

PUBLIC HEARING Tuesday, June 8, 2021 @ 5:30 PM George Fraser Room, Ucluelet Community Centre, 500 Matterson Drive, Ucluelet

AGENDA

This Public Hearing is being held electronically, without in-person public attendance, under Ministerial Order M192 and due to the COVID-19 Pandemic.

The public can participate in this Public Hearing by phone, through Zoom online, or by email.

By Phone: dial 1 778 907 2071. When prompted, enter Webinar ID 823 9548 5323 and hit the # sign. No participation ID is required.

• To speak, press *9. When its your turn, staff will unmute your mic, and Zoom will indicate that you have been unmuted. You may need to unmute your mic as well by pressing *6.

By Zoom: enter https://us02web.zoom.us/j/82395485323 into your browser and follow the prompts. Please update your Zoom name to your first and last name.

To speak, click the "Raise Your Hand Icon". When its your turn, staff will unmute your mic and Zoom
will indicate that you have been unmuted. You may need to unmute your mic as well. If you are
participating via Zoom online, you can also leave a comment in the chat and a Staff member will read
it during the public input section.

By Email: send your comments to communityinput@ucluelet.ca before the public hearing is closed. Comments received after the Public Hearing closes, will not be forwarded to Council. Emails will be read by staff during the public input sections.

Page

- CALL TO ORDER
- 2. ACKNOWLEDGEMENT OF FIRST NATIONS TERRITORY

Council would like to acknowledge the Yuułu?ił?atḥ First Nation, on whose traditional territories the District of Ucluelet operates.

NOTICE OF VIDEO RECORDING

Audience members and delegates are advised that this proceeding is being video broadcast on YouTube, which may store data on foreign servers.

- 4. LATE ITEMS
- 5. STATEMENT OF THE CHAIR
 - 5.1. Review of the Public Hearing Procedures

6. PUBLIC HEARING - DISTRICT OF UCLUELET ZONING AMENDMENT BYLAW NO. 1291, 2021 (829 RAINFOREST DRIVE) 6.1. Proposed Bylaw 3 - 17 1. Public Notice Summary 2. Related Documents (Bylaw, Staff Reports & Council Meeting Minute Excerpts) Notice - Zoning Amendment Bylaw No. 1291, 2021 Bylaw - Zoning Amendment Bylaw No. 1291, 2021 Report - 2021-04-27 Regular Meeting Report 21-56 Minutes - 2021-04-27 Regular Minutes Excerpts 6.2. Written Submissions Received During the Notice Period 6.3. **Public Input** 7. PUBLIC HEARING - DISTRICT OF UCLUELET ZONING AMENDMENT BYLAW NO. 1284, 2021 (LOT 16 MARINE DRIVE) 7.1. Proposed Bylaw 19 - 122 1. Public Notice Summary 2. Related Documents (Bylaw, Staff Reports, Council Meeting Minute Excerpts & Other Related Documents) Notice - Zoning Amendment Bylaw No. 1284, 2021 Bylaw - Zoning Amendment Bylaw No. 1284, 2021 Report - 2021-03-23 Regular Meeting Report 21-35 Minutes - 2021-03-23 Regular Minutes Excerpts Other Related Document - 2018-12-12 Public Info Meeting Summary 7.2. Written Submissions Received During the Notice Period 123 - 167 2021-03-27 Poruchny 2021-05-28 Andrea & Marc 2021-05-31 de Jong & Gauthier 2021-05-31 Murray 2021-06-01 Ayre 2021-06-01 Pluegge 2021-06-02 Ardent Properties The Ridge VIS4490 7.3. **Public Input**

8. ADJOURNMENT



NOTICE OF PUBLIC HEARING

Notice is hereby given that a Public Hearing pursuant to Sections 464 and 466 of the *Local Government Act* will be held at the Ucluelet Community Centre, located at 500 Matterson Drive, Ucluelet B.C., on **Tuesday, June 8, 2021 Commencing at 5:30 p.m.**

District of Ucluelet Zoning Amendment Bylaw No. 1291, 2021

In general terms the purpose of this proposed Bylaw is to amend Schedule B of the District of Ucluelet Zoning Bylaw No. 1160, 2013, as amended, by adding the following subsection (3) to section CD-3A.1.1 in alphanumerical order, as follows:

"(3) On Lot 38, District Lot 282, Clayoquot District, Plan VIP79602 (829 Rainforest Drive), Accessory Residential Dwelling Unit is also permitted as a secondary use to the principal Single Family Dwelling, located within a detached accessory building on the same property, provided that the Single Family Dwelling does not contain a Secondary Suite or a Bed and Breakfast."



Subject property – 829 Rainforest Drive

Anyone who believes this bylaw will affect their interests may make a written submission and/or will be given an opportunity to be heard at the Public Hearing as follows:

Participate by Written Submission:

Written submissions must be received before the start of the Public Hearing and include your name and street address. They are considered part of the public record pursuant to the Freedom of Information and Protection of Privacy Act.

Drop-off or Mail

Email

Box 999 200 Main Street Ucluelet, BC, VOR 3A0 (there is a drop-box on site) $\underline{communityinput@ucluelet.ca}$

Attend the Public Hearing:

Due to the COVID-19 Pandemic and to ensure physical distancing, the District of Ucluelet is offering an opportunity to participate by electronic means pursuant to Ministerial Order No. 192. Anyone who believes they are affected by the proposed bylaw will be given the **opportunity to be heard via Zoom**. The public hearing will also be livestreamed on the District of Ucluelet's YouTube Channel. Zoom meeting details are below. For more information about how to participate via Zoom visit https://ucluelet.ca/community/district-of-ucluelet-council/public-hearings or contact the Corporate Service Department at 250-726-7744 or

In-person

Via Zoom

Due to the COVID-19 pandemic, in-person attendance is not permitted at this public hearing.

jrotenberg@ucluelet.ca.

Webinar ID: 823 9548 5323. Participant **ID Not** required. Join from a PC, Mac, iPad, iPhone or Android device:

• URL: https://us02web.zoom.us/j/82395485323
Or iPhone one-tap:

+17789072071,,82395485323# Canada

Or join by phone:

• Canada: +1 778 907 2071 International numbers available: https://us02web.zoom.us/u/keHGYDxFP5

Review the application:

The application, bylaw and other relevant materials may be inspected online at

https://ucluelet.ca/community/district-of-ucluelet-council/public-hearings. Paper copies are available for inspection at the District of Ucluelet Office, 200 Main St., Ucluelet BC (Monday to

Friday, 9:00 AM - 12:00 PM and 1:00 PM - 4:00 PM, excluding statutory holidays).

Questions?

Contact the District of Ucluelet Planning Department at 250-726-7744 or itowgood@ucluelet.ca.

Dated May 19, 2021: Ucluelet BC

DISTRICT OF UCLUELET

Zoning Amendment Bylaw No. 1291, 2021

A bylaw to amend the "District of Ucluelet Zoning Bylaw No. 1160, 2013". (829 Rainforest Drive)

WHEREAS the District of Ucluelet Council by Bylaw No. 1160, 2013, adopted the Zoning Bylaw and now deems it appropriate to amend the Zoning Bylaw;

NOW THEREFORE the Council of the District of Ucluelet, in open meeting assembled, enacts as follows:

1. Text Amendment:

Schedule B of the District of Ucluelet Zoning Bylaw No. 1160, 2013, as amended, is hereby further amended by adding the following subsection (3) to section CD-3A.1.1 in alphanumerical order, as follows:

"(3) On Lot 38, District Lot 282, Clayoquot District, Plan VIP79602 (829 Rainforest Drive), *Accessory Residential Dwelling Unit* is also permitted as a secondary use to the principal *Single Family Dwelling*, located within a detached accessory building on the same property, provided that the *Single Family Dwelling* does not contain a *Secondary Suite* or a *Bed and Breakfast.*"

2. Citation:

This bylaw may be cited as "District of Ucluelet Zoning Amendment Bylaw No. 1291, 2021".

READ A FIRST TIME this 27 th day of A	April, 2021.
READ A SECOND TIME this 27 th day o	of April, 2021.
PUBLIC HEARING this day of , 20	021.
READ A THIRD TIME this day of	
-	, 2021.
ADOPTED this day of , 2021.	
CERTIFIED A TRUE AND CORRECT CO Bylaw No. 1291, 2021."	DPY of "District of Ucluelet Zoning Amendment
Mayco Noël Mayor	Corporate Officer
THE CORPORATE SEAL of the District of Ucluelet was hereto affixed in the presence of:	
Corporate Officer	

District of Ucluelet Zoning Amendment Bylaw No. 1291, 2021

Page 2



STAFF REPORT TO COUNCIL

Council Meeting: April 27, 2021 500 Matterson Drive, Ucluelet, BC VOR 3A0

FROM: BRUCE GREIG, MANAGER OF COMMUNITY PLANNING FILE NO: 3360-20-RZ21-

03

SUBJECT: ZONING AMENDMENT FOR 829 RAINFOREST REPORT NO: 21-56

DRIVE

ATTACHMENT(S): APPENDIX A - BYLAW No. 1291, 2021

APPENDIX B - APPLICATION

1. Requested resolution:

A. **THAT** Council give first and second reading to District of Ucluelet Zoning Amendment Bylaw No. 1291, 2021, and refer the bylaw to a public hearing.

2. Purpose:

To provide Council with information on an application to amend Zoning Bylaw No. 1160, 2013, for Lot 38, District Lot 282, Clayoquot District, Plan VIP79602 - 829 Rainforest Drive (the **Subject Property**) to allow for a detached Accessory Residential Dwelling Unit (**ARDU**) provided that the Single-Family Dwelling does not contain a Secondary Suite (**SS**) or Bed and Breakfast(**B&B**).



Figure 1 - Subject Property

1

3. Background:

The subject property is a vacant 0.6-acre residential lot on Rainforest Drive. There are residential properties to the sides and rear of the subject property as well as to the front and across Rainforest Drive. Along the southern property line there is a public path that connects the Rainforest Area to the St. Jacques Area. The applicant submitted this application (**Appendix B**) to add an ARDU on March 8, 2021.

4. Discussion:

Council has seen a few similar applications in recent years where a ARDU is added as a secondary use provided that the Single-Family Dwelling does not contain a SS or a B&B. Planning Staff have been working on a report that reviews the integration of ARDU's into residential zones along with other zoning consideration that look to the attainability and affordability of the community's residential neighborhoods. Not wanting to let this application get caught in that bigger conversation, this application is being brought forward on its own accord.

The Subject Property is currently zoned *CD-3A Subzone–District Lot 282* and has the following permitted uses:

- (1) Principal:
 - (a) Single Family Dwelling
- (2) Secondary:
 - (a) Bed and Breakfast
 - (b) Secondary Suite

The applicant is proposing to relinquish the allowance for a B&B or SS in favor of a 60m ARDU located as indicated in the following site plan:

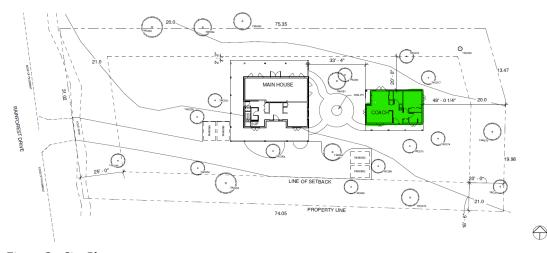


Figure 2 - Site Plan

2

The subject property is a large property with the ARDU unit located well within the required setbacks. The impact of this small separate dwelling would be less than the existing potential impact from a three-unit B&B. To allow an ARDU on the subject property the following would need to be added alphanumerically to section CD-3A.1.1 as follows:

"(3) On Lot 38, District Lot 282, Clayoquot District, Plan VIP79602 (829 Rainforest Drive), Accessory Residential Dwelling Unit is also permitted as a secondary use to the principal Single-Family Dwelling, located within a detached accessory building on the same property, provided that the Single Family Dwelling does not contain a Secondary Suite or a Bed and Breakfast."

Council has seen similar applications where the owner was required to enter into a section 219 restrictive covenant to ensure the size and location of the proposed development. In this case, the CD-3A Zone has large accessory building setbacks (5m to the side and rear yard) and a maximum building size of $60m^2$ (same as proposed), therefore a section 219 covenant may not be necessary. The addition of a section 219 restrictive covenant remains an option if Council desires more surety of the ARDU's location.

5. Financial Implications:

There are no direct financial implications to the District of Ucluelet.

6. Policy or Legislative Impacts:

As the requested change does not change the Residential – Single Family land use designation, Staff consider this application to be consistent with the *Official Community Plan*.

7. <u>Options:</u>

Staff support the zoning amendment for the ARDU being proposed in this application for 829 Rainforest Drive. Alternatively, Council could consider the following:

B. THAT Council provide alternative direction to staff.

Respectfully submitted: Bruce Greig, Manager of Planning

John Towgood, Planner 1

3

Appendix A

DISTRICT OF UCLUELET

Zoning Amendment Bylaw No. 1291, 2021

A bylaw to amend the "District of Ucluelet Zoning Bylaw No. 1160, 2013". (829 Rainforest Drive)

WHEREAS the District of Ucluelet Council by Bylaw No. 1160, 2013, adopted the Zoning Bylaw and now deems it appropriate to amend the Zoning Bylaw;

NOW THEREFORE the Council of the District of Ucluelet, in open meeting assembled, enacts as follows:

1. Text Amendment:

Schedule B of the District of Ucluelet Zoning Bylaw No. 1160, 2013, as amended, is hereby further amended by adding the following subsection (3) to section CD-3A.1.1 in alphanumerical order, as follows:

"(3) On Lot 38, District Lot 282, Clayoquot District, Plan VIP79602 (829 Rainforest Drive), *Accessory Residential Dwelling Unit* is also permitted as a secondary use to the principal *Single Family Dwelling*, located within a detached accessory building on the same property, provided that the *Single Family Dwelling* does not contain a *Secondary Suite* or a *Bed and Breakfast.*"

2. Citation:

This bylaw may be cited as "District of Ucluelet Zoning Amendment Bylaw No. 1291, 2021".

District of Ucluelet Zoning Amendment Bylaw No. 1291, 2021

Page 1

READ A FIRST TIME this day of	, 2021.
READ A SECOND TIME this day of	, 2021.
PUBLIC HEARING this day of , 20	021.
READ A THIRD TIME this day of	, 2021.
ADOPTED this day of , 2021.	
CERTIFIED A TRUE AND CORRECT CO Bylaw No. 1291, 2021."	DPY of "District of Ucluelet Zoning Amendment
Mayco Noël	
Mayor	Corporate Officer
THE CORPORATE SEAL of the	
District of Ucluelet was hereto	
affixed in the presence of:	
Corporate Officer	

District of Ucluelet Zoning Amendment Bylaw No. 1291, 2021

Page 2

Appendix B

District of Ucluelet Zoning Bylaw Amendment RE: 829 Rainforest drive

Attn: District of Ucluelet Council

We are applying for a zoning bylaw amendment to use a proposed detached accessory building as an accessory residential dwelling unit (ARDU) for a long term tenant. The proposed detached accessory unit is to be constructed at the same time as the principal residence.

This site is 2,413.6m2 (0.6 acres) in the Rainforest development. The proposed house and accessory building are sited to the middle/rear of the property to provide privacy from the road. The accessory building is located behind the principal residence along the rear of the property for privacy and to minimize impact to the neighbourhood and neighbours. The proposed house complies with the CD-3A zoning requirements. The home is 2,192 square foot single family residence. The accessory building also complies with the CD-3A zoning guidelines under 645 sf and under 18'.

As a long term west coast family, we are feeling the effects of the increasing costs. Being able to utilize the accessory unit as an ARDU will alleviate the need for childcare and long distance elderly care by providing a home for Adela's mother. The ARDU accessory unit will never be used for any short term rental operations.

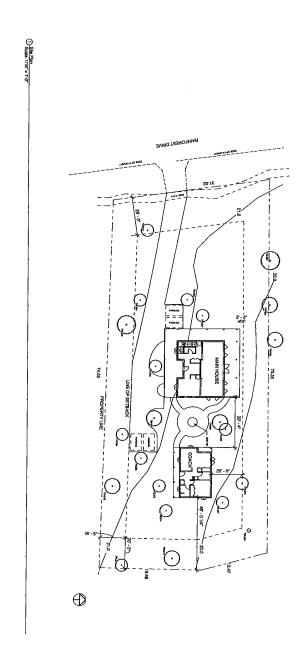
Our goal for this zoning bylaw amendment is to be able to manage to offset living costs by all moving to the same property. Please consider this zoning bylaw amendment to help support a long term west coast family. A set of building plans is included with the application which shows the proposed principal residence and the proposed accessory building.


Thank you for your time and consideration.

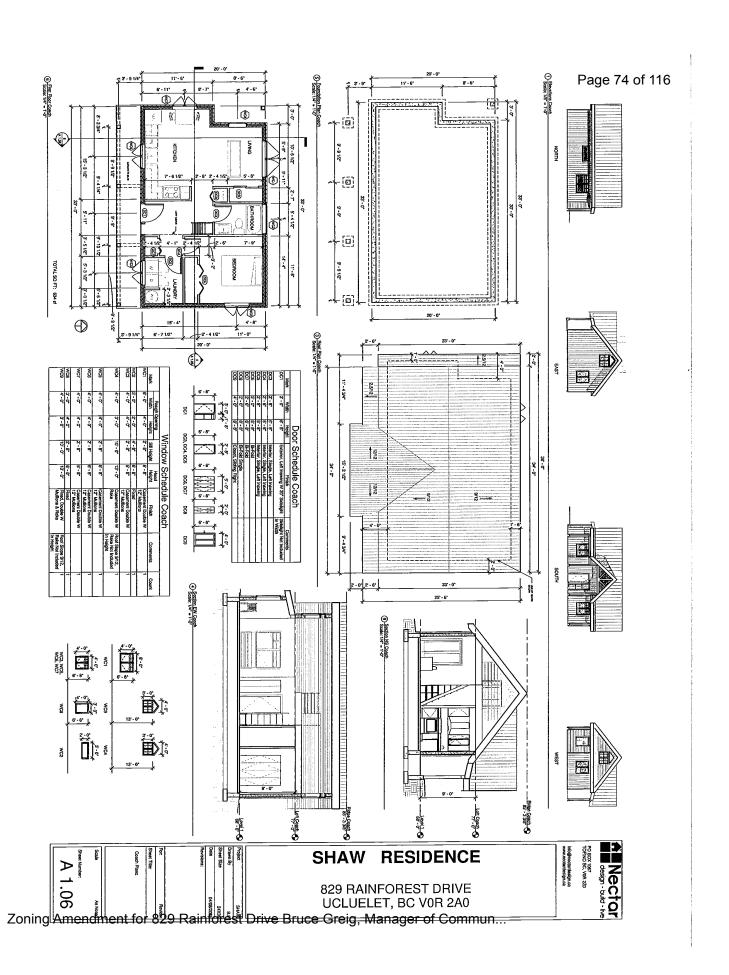
Kind regards,

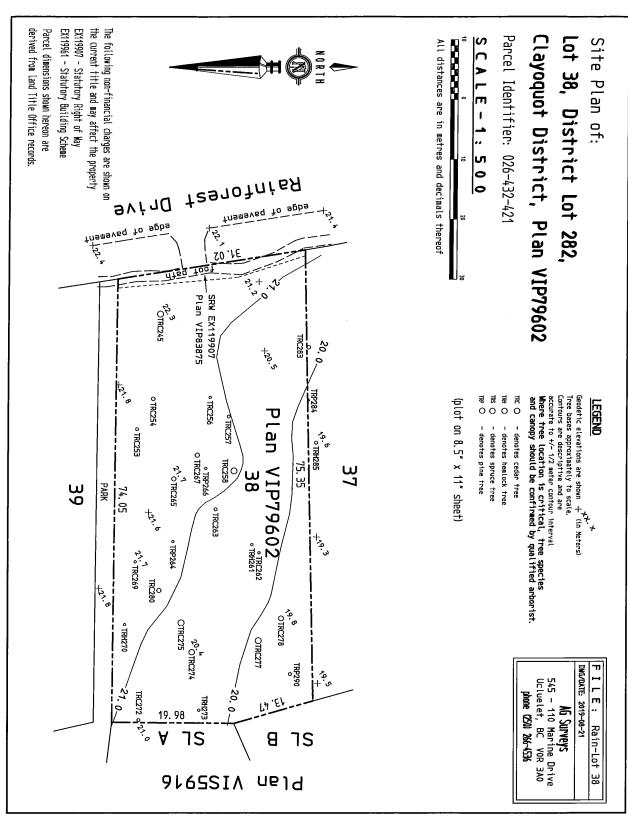
Christopher Randall Shaw

Adela Christine Fawkes









Zoning Amendment for 829 Rainforest Drive Bruce Greig, Manager of Commun...



Excerpts from the April 27, 2021 Regular Meeting Minutes

14.2 Zoning Amendment for 829 Rainforest Drive Bruce Greig, Manager of Community Planning

Mr. Greig outlined this report, the attached rezoning application and zoning amendment bylaw. He noted that the rezoning would allow for an accessory dwelling unit which may not be used for short term rentals.

2021.2162.REGULAR It was moved by Councillor McEwen and seconded by Councillor Cole

THAT Council give first and second reading to District of Ucluelet Zoning Amendment Bylaw No. 1291, 2021, and refer the bylaw to a public hearing. CARRIED.



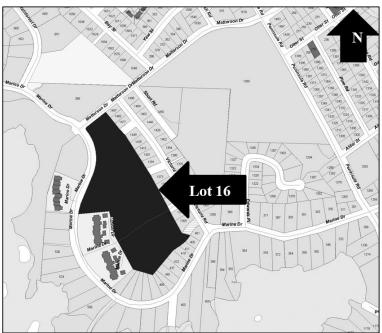
NOTICE OF PUBLIC HEARING

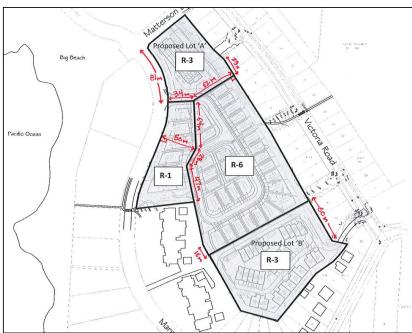
Notice is hereby given that a Public Hearing pursuant to Sections 464 and 466 of the Local Government Act will be held at the Ucluelet Community Centre, located at 500 Matterson Drive, Ucluelet B.C., on **Tuesday, June 8, 2021 Commencing at 5:30 p.m.**

District of Ucluelet Zoning Amendment Bylaw No. 1284, 2021

In general terms the purpose of this proposed Bylaw is to amend the District of Ucluelet Zoning Bylaw No. 1160, 2013 (the "Zoning Bylaw") for a proposed development of a rental apartment, large-lot single family housing, small-lot single family housing and townhouses on the property described as Lot 16, District Lot 281, Clayoquot District, Plan VIP76214 except part in plans VIP80735, VIP83067 and VIP86140 - PID 025-812-823 - ("Lot 16") by:

- 1. adding "R-6" to the list of residential zones to which Section 306.3(7) applies (excluding uncovered patios from setbacks).
- 2. adding a new zone "R-6 Zone INFILL SINGLE FAMILY RESIDENTIAL" intended for single family residential development providing for a mix of compact lots sizes and housing options, with additional accessory residential dwelling unit uses (suite or cottage) on lots larger than 480m² (to see the entirety of the regulations associated to the R-6 zone follow the directions as listed below).
- 3. adding the following regulations that would apply specifically to the areas of Lot 16 proposed to be zoned R-3 High Density Residential:
 - (1) on proposed Lot 'A' (Apartment site) subject to registration of a Housing Agreement to the satisfaction of the District restricting the use of multiple family residential dwelling units to rental tenancy and prohibiting strata conversion;
 - a.) the lot is exempt from the minimum on-site outdoor recreation space requirement typical for multiple family residential properties;
 - b.) the maximum density is 48 units (83 units per hectare); and,
 - c.) the maximum height is 16m (52 ft)";
 - (2) on proposed Lot 'A' the minimum setbacks for principal buildings from adjacent lot lines shall be 8m from Matterson Drive, 10m from Marine Drive and 6m from all other lot lines;
 - (3) on proposed Lot 'A' the maximum floor area of an individual multiple family dwelling unit shall be 77m2 (825 ft2);
 - (4) on Proposed lot 'B' (Townhome site) the maximum density is 28 units (20 units per hectare); and,
 - (5) on proposed Lot 'B' the minimum setbacks for principal buildings from external lot lines shall be 10m.
- 4. by changing the zoning designation of **Lot 16** from CD-2 Zone (Big Beach), Subzone "CD-2A.1.6 Big Beach Estates", to areas designated as "R-1: Single Family Residential", "R-3: High Density Residential" and "R-6: Infill Single-Family Residential" as outlined in black on the proposed zoning map amendment below:





Subject property

Propose "Zoning Map" amendment

Anyone who believes this bylaw will affect their interests may make a written submission and/or will be given an opportunity to be heard at the Public Hearing as follows:

Participate by Written Submission:

Written submissions must be received before the start of the Public Hearing and include your name and street address. They are considered part of the public record pursuant to the Freedom of Information and Protection of Privacy Act.

Drop-off or Mail Email

Box 999 200 Main Street <u>communityinput@ucluelet.ca</u>

Ucluelet, BC, VOR 3A0 (there is a drop-box on site)

Attend the Public Hearing:

Due to the COVID-19 Pandemic and to ensure physical distancing, the District of Ucluelet is offering an opportunity to participate by electronic means pursuant to Ministerial Order No. 192. Anyone who believes they are affected by the proposed bylaw will be given the **opportunity to be heard via Zoom**. The public hearing will also be livestreamed on the District of Ucluelet's YouTube Channel. Zoom meeting details are below. For more information about how to participate via Zoom visit https://ucluelet.ca/community/district-of-ucluelet-council/public-hearings or contact the Corporate Service Department at 250-726-7744 or jrotenberg@ucluelet.ca.

In-person

Due to the COVID-19 pandemic, inperson attendance is not permitted at this public hearing.

Via Zoom

Webinar ID: 823 9548 5323. Participant **ID Not** required. Join from a PC, Mac, iPad, iPhone or Android device:

• URL: https://us02web.zoom.us/j/82395485323

Or iPhone one-tap:

• +17789072071,,82395485323# Canada

Or join by phone:

• Canada: +1 778 907 2071

International numbers available: https://us02web.zoom.us/u/keHGYDxFP5

Review theThe application, bylaw and other relevant materials may be inspected online at https://ucluelet.ca/community/district-of-ucluelet-council/public-hearings. Pap

https://ucluelet.ca/community/district-of-ucluelet-council/public-hearings. Paper copies are available for inspection at the District of Ucluelet Office, 200 Main St., Ucluelet BC (Monday to Friday, 9:00 AM - 12:00 PM and 1:00 PM - 4:00 PM, excluding statutory holidays).

Questions? Contact the District of Ucluelet Planning Department at 250-726-7744 or itowgood@ucluelet.ca.

Dated May 19, 2021: Ucluelet BC

DISTRICT OF UCLUELET

Zoning Bylaw Amendment Bylaw No. 1284, 2021

A bylaw to amend the "District of Ucluelet Zoning Bylaw No. 1160, 2013". (Zoning amendments for the proposed development of Lot 16 Marine Dr.).

WHEREAS Section 479 and other parts of the *Local Government Act* authorize zoning and other development regulations;

NOW THEREFORE the Council of the District of Ucluelet, in open meeting assembled, enacts as follows;

1. Text Amendment:

The District of Ucluelet Zoning Bylaw No. 1160, 2013, as amended, is hereby further amended as follows:

- **A.** By amending within <u>Division 300 General Prohibitions and Regulations</u>, <u>Section 306 Building s & Structures Setbacks and Siting</u>, such that "R-6" is added to the list of residential zones to which Section 306.3(7) applies.
- **B.** By adding a new Residential zone, to Schedule B The Zones that directly follows R-5 Zone Compact Single Family Residential such that the new section reads as follows:

"R-6 Zone - INFILL SINGLE FAMILY RESIDENTIAL

This Zone is intended for single family residential development providing for a mix of compact lots sizes and housing options, with additional accessory residential dwelling unit uses on the larger lots.

R-6.1 Permitted Uses

- R-6.1.1 The following uses are permitted, but *secondary permitted uses* are only permitted in conjunction with a *principal permitted use*:
 - (1) Principal:
 - (a) Single Family Dwelling
 - (2) Secondary:
 - (a) Home Occupation
 - (b) The following additional *secondary permitted uses* are only permitted on lots of 480m² area or greater:

District of Ucluelet Zoning Bylaw Amendment Bylaw No. 1284, 2021

Page 1

- (i) Secondary Suite; or,
- (ii) Accessory Residential Dwelling Unit

R-6.2 Lot Regulations

R-6.2.1	Minimum Lot Size:	360 m ² (3,875 ft ²)
R-6.2.2	Maximum Average Lot Size	480 m ² (5,167 ft ²)
R-6.2.3	Maximum Lot Size:	600 m ² (6,458 ft ²)
R-6.2.4	Minimum Lot Frontage:	10 m (33 ft)

R-6.3 Density:

R-6.3.1 Maximum Floor Area Ratio: 0.35

R-6.3.2 Maximum Floor Area Ratio with secondary suite

or accessory residential dwelling unit 0.5

R-6.3.3 Maximum Lot Coverage: 45%

R-6.4 Maximum Size (Gross Floor Area):

R-6.4.1 Principal Building: n/a

R-6.4.2 Accessory Buildings: 90 m² (968 ft²) combined total

R-6.5 Maximum Height:

R-6.5.1	Principal Buildings & Structures:	8.5 m (28 ft)
R-6.5.2	Accessory Buildings & Structures:	5.5 m (18 ft)
R-6.5.3	Accessory Residential Dwelling Unit:	7.5m (25 ft)

R-6.6 Minimum Setbacks:

R-6.6.1 The following minimum setbacks apply, as measured from the *front lot line*, rear lot line and side lot lines(s), respectively:

	(a) Front	(b) Rear Yard	(c) Side Yard -	(d) Side Yard -
	Yard	Setback	Interior	Exterior Setback
	Setback		Setback	
(1) Principal	3 m (9.8 ft)	3 m (9.8 ft)	1.5 m (5 ft)	2.5 m (8.2 ft)
(2) Garage face	6m (19.6 ft)	n/a	n/a	n/a
(3) Accessory		3m (9.8 ft)	1.5 m (5 ft)	2.5 m (8.2 ft)

R-6.6.2 In addition, no *accessory building* may be located between the front face of the principal building and the street."

C. By adding the following subsection to section R-3 in alphanumerical order, as follows:

"R-3.8 Other Regulations

- R-3.8.1 Notwithstanding other regulations in this bylaw, on the R-3 zoned portions of the lands legally described as Lot 16, District Lot 281, Clayoquot District, Plan VIP76214 except part in plans VIP80735, VIP83067 and VIP86140: PID 025-812-823 (Lot 16 Marine Drive), the following regulations apply:
 - (1) on proposed Lot 'A' (Apartment site) subject to registration of a Housing Agreement to the satisfaction of the District restricting the use of multiple family residential dwelling units to rental tenancy and prohibiting strata conversion;
 - a.) the lot is exempt from the minimum useable outdoor recreation space requirement found in the definition of *multiple family residential* in section 103;
 - b.) the maximum density is 48 units (83 units per hectare); and,
 - c.) the maximum height is 16m (52 ft)";
 - (2) on proposed Lot 'A' the minimum setbacks for principal buildings from adjacent lot lines shall be as follows:

a.) from Matterson Drive: 8m (26ft) b.) from Marine Drive: 10m (33 ft) c.) from all other lot lines: 6m (20 ft)

- (3) on proposed Lot 'A' the maximum floor area of an individual multiple family dwelling unit is $77m^2$ (825 ft²);
- (4) on Proposed lot 'B' (Townhome site) the maximum density is 28 units (20 units per hectare);
- (5) on proposed Lot 'B' the minimum setbacks for principal buildings from external lot lines shall be 10m (33 ft)."; and,
- **D.** By deleting subsection CD-2A.1.6 from the regulations under the CD-2 Zone BIG BEACH.

2. Map Amendment:

Schedule A (Zoning Map) of District of Ucluelet Zoning Bylaw No. 1160, 2013, as amended, is hereby further amended by changing the zoning designation of Lot 16, District Lot 281, Clayoquot District, Plan VIP76214 except part in plans VIP80735, VIP83067 and VIP86140 (PID 025-812-823) from CD-2 Zone (Big Beach), Subzone "CD-2A.1.6 Big Beach Estates", to areas designated as "R-1: Single Family Residential", "R-3: High Density Residential" and "R-6: Infill Single-Family Residential" as outlined in black on the map attached to this Bylaw as Appendix "A".

3. Citation:

This bylaw may be cited as "District of Ucluelet Zoning Amendment Bylaw No. 1284, 2021".

READ A FIRST TIME this **23rd** day of **March**, 2021.

READ A SECOND TIME this **23rd** day of **March**, 2021.

PUBLIC HEARING held this day of , 2021.

READ A THIRD TIME this day of , 2021.

ADOPTED this day of , 2021.

Corporate Officer

CERTIFIED A TRUE AND CORRECT COPY of "District of Ucluelet Zoning Amendment Bylaw No. 1284, 2021."

Mayco Noël	Joseph Rotenberg	
Mayor	Corporate Officer	
THE CORPORATE SEAL of the		
District of Ucluelet was hereto		
affixed in the presence of:		
Joseph Rotenberg		

District of Ucluelet Zoning Bylaw Amendment Bylaw No. 1284, 2021

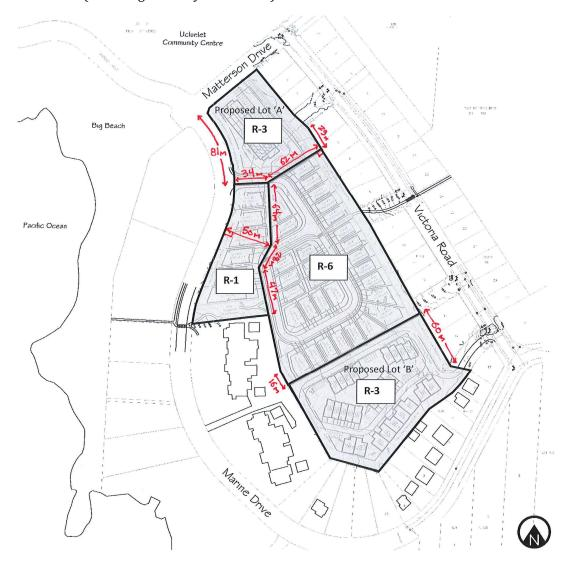
Page 4

APPENDIX 'A' to District of Ucluelet Zoning Amendment Bylaw No. 1284, 2021 (Lot 16 Marine Drive)

From: CD-2A.1.6 Big Beach Estates

To: R-1 (Single Family Residential);
R-3 (High Density Residential); and,

R-6 (Infill Single-Family Residential) as shown:



District of Ucluelet Zoning Bylaw Amendment Bylaw No. 1284, 2021



STAFF REPORT TO COUNCIL

Council Meeting: March 23, 2021 500 Matterson Drive, Ucluelet, BC VOR 3A0

FROM: BRUCE GREIG, MANAGER OF COMMUNITY PLANNING FILE NO: 3360-20-RZ19-02

SUBJECT: ZONING AMENDMENT: LOT 16 MARINE DRIVE REPORT NO: 21-35

ATTACHMENT(S): APPENDIX A – ZONING AMENDMENT BYLAW No. 1284, 2021

APPENDIX B - OPTIONAL AMENDMENT TO BYLAW NO. 1284 (TO ADD B&B'S)

APPENDIX C – APPLICATION MATERIALS APPENDIX D – ADDITIONAL BACKGROUND

1. Recommendations:

THAT Council, with regard to the proposed development of Lot 16 District Lot 281 Clayoquot District Plan VIP76214 Except part in plans VIP80735, VIP83067 and VIP86140 ("Lot 16"):

- 1. introduce and give first reading to District of Ucluelet Zoning Amendment Bylaw No. 1284, 2021;
- 2. give second reading to District of Ucluelet Zoning Amendment Bylaw No. 1284, 2021;
- **3.** direct staff to give notice for a public hearing to be held on District of Ucluelet Zoning Amendment Bylaw No. 1284, 2021;
- **4.** indicate to the applicant that a variance to allow the requested 16m height for a fourth storey on the proposed apartment building would best be considered under a Development Variance Permit once architectural plans have been submitted;
- 5. indicate to the applicant and the public that adoption of District of Ucluelet Zoning Amendment Bylaw No. 1284, 2021, would be subject to registration of a Section 219 restrictive covenant on the title of the subject property to ensure, as a matter of public interest, that the following conditions and offers be satisfied as the property is subdivided and developed:
 - a. construction and development of the rental apartment building on proposed Lot 'A' (the "Apartment site") be in the first phase of the development;
 - b. dedication of a 10m wide park greenbelt along the eastern (Victoria Drive side) boundary of the property, as proposed;
 - c. dedication of a park area of approximately 1,300m2 on the western (Marine Drive) side of the property, as proposed;

1

- registration of a greenspace covenant on a 10m wide strip along the Marine Drive frontage of the subject property to retain vegetation and preclude driveway access along this road corridor, as proposed;
- e. extension of the proposed new road to connect to Victoria Drive in the general location as shown in Figure 7 of the staff report;
- f. vehicle access to the proposed Lot 'B' ("Townhouse site") be from the new internal road only;
- g. the proposed amenity contributions of \$1,000 per multi-family unit or single-family lot be payable prior to approval of a subdivision plan creating the corresponding development parcels;
- h. the proposed transfer of ownership of one small serviced residential lot to the District at the time of subdivision approval; and,
- i. registration of the Housing Agreement on the title of proposed Lot 'A' (the "Apartment site") at the time of subdivision approval to ensure that the apartments are rental tenure only and will not be subject to strata conversion.

2. Purpose:

To provide Council with information on a request to amend the *District of Ucluelet Zoning Bylaw No.* 1160, 2013 (the "Zoning Bylaw"), that is reflective of the applicant's proposed "proof-of-concept" plans (the "Concept Plans") over Lot 16 District Lot 281 Clayoquot District Plan VIP76214 Except part in plans VIP80735, VIP83067 and VIP86140 (Lot 16).

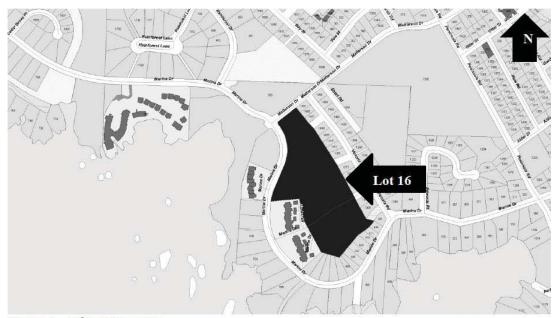


Figure 1 - Subject Property

2

3. The Proposal:

Lot 16 is a 12.7 acre property centrally located within walking distance to the schools, the Ucluelet Community Center, Big Beach Park, and the Village Square. The subject property currently holds the *CD-2A.1.6 Big Beach Estates* zoning designation. For background on the CD-2A zoning, see **Appendix D.**

The proposal submitted by MacDonald Gray on behalf of Nored Developments is to rezone Lot 16 to enable the development of several forms of housing:

- o a 48-unit rental apartment building on the corner of Matterson Drive and Marine Drive (label **A** in Figure 2 below);
- o 6 R-1 Single Family Residential lots on Marine Drive (label **B** in Figure 2);
- o 30 smaller Single Family Residential lots in a new zone (labels C and D in Figure 2); and,
- o 28 townhouse Multi-Family units (label **E** in Figure 2).

The development would include new internal roads and pathways, a 10m dedicated park buffer between the new development and properties on Victoria Road, and an area of park dedication (label **F** in Figure 2) between "The Ridge" development and the new single-family lots (see **Figures 2 & 3** and detailed plans in **Appendix C**).



Figure 2 - illustrative Site Plan (from application)

The applicant held a public information meeting on the 7th of December, 2018, and a summary of that meeting has been submitted by the applicant (see **Appendix C**). The current application and Concept Plans reflect a number of changes made after receiving public comment.

3

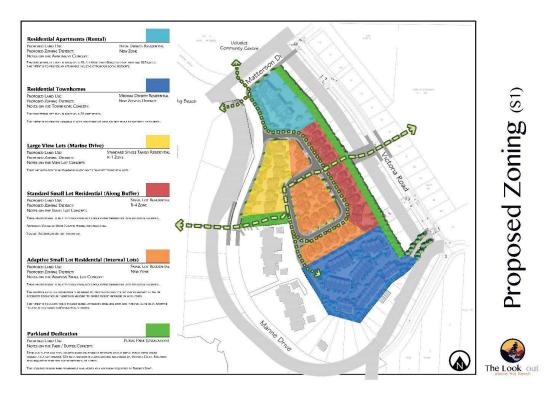


Figure 3 - Site Plan showing land use areas, access and pedestrian circulation (from application)

The Concept Plans submitted are not being presented as finalized plans – this application is not for a Development Permit (DP) at this time, rather it is for rezoning to permit the proposed uses and densities. The plans submitted with the application have been thought through in detail as "proof of concept" drawings, with the expectation that adjustments will be made as the property develops through the future stages of subdivision and DP approvals.

Staff have worked with the applicant to mutually understand the developer's goals as well as the public benefits which could come from this development. As a result, some adjustments to the plans are recommended by staff and are discussed below. The zoning amendment bylaw which has been drafted (see **Appendix 'A'**) accommodates the proposed uses and densities shown; the applicant is asking for two changes which, if supported by Council, could be inserted into the bylaw before proceeding to a public hearing (see **Appendix 'B'** and options discussed below).

4. Discussion:

This application proposes a positive change from the current CD zoning for resort condo use. This is a good, central location for additional new housing in Ucluelet. The proposal would result in a mix of housing; with different sizes, types and costs resulting from the proposed mix.

Given the central location within walking distance to the village core, community center, schools and parks, this presents a great opportunity to add diverse residential density and create a walkable neighbourhood in this location. The proposed development mix is commended for including large lots, small lots, rental apartments, and townhomes offering housing in different

4

forms and affordability. The positioning of these uses with the apartment on the corner, the townhouses to the south and residential lots in between creates a clean development pattern and locates uses suitable to the adjacent lands and their context. The densities proposed are higher than found in existing single-family neighbourhoods in Ucluelet (befitting the point in time this is being proposed, and the current land values), but the proposed development also presents transitions and greenspace thoughtfully placed to minimize impact on existing adjacent uses and people's homes.

This report looks at the proposed zoning for uses and densities, issues of access, servicing and proposed amenities; zoning boundaries follow the general location of future road centerlines and boundaries between different uses. The details of the multiple-family development blocks would be subject to future DP applications which would be required as each of those sites develops.

4.1. Rental Apartment Building:

The applicant is proposing that the first phase of developing Lot 16 would be a four-storey, 48-unit Multiple Family Residential apartment building for rental tenancy only. The apartment building would be located at the corner of Marine Drive and Matterson Drive, with access from both Matterson and the new internal road. The proposed 10m park dedication of a treed buffer would separate the apartment parking lot from the adjacent homes on Victoria Road.

The draft Bylaw No. 1284 would designate this portion of the site as R-3 High Density Residential to accommodate proposed apartment use. The proposed new site-specific regulations in section R-3.8.1(1), (2) and (3) are tailored to this proposal (see **Appendix 'A'**).

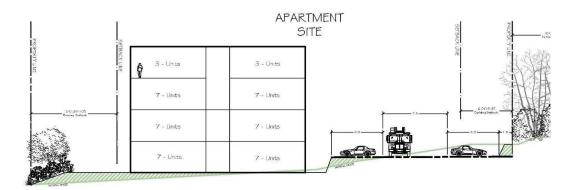
These apartments would not be permitted for short-term rental for tourist accommodation, nor would they be stratified for individual ownership. These provisions would be included in a Housing Agreement with the District of Ucluelet, registered on the property title (see recommendation **5(i)** above).

The addition of 48 rental apartments would be a valuable addition to the housing supply in Ucluelet; the applicant's commitment to developing this portion of the site for rental housing is significant, and should be considered among the amenities or other community benefits presented by this proposal.

Building Height:

The R-3 zone currently permits a maximum height of 11m which accommodates a 3-storey building. At this point there are no detailed design drawings of the building or site that would form part of this application; this is a rezoning application only and not a request for a DP at this stage.

5



Apartment / Multi-Unit Residential Concept (Subject to a future Development Permit Application process)

Figure 4 – preliminary section through Apartment site

The applicant has requested that the R-3 zoning include a site-specific provision to allow the maximum height of the building to be increased from 11m to 16m to accommodate a 4-storey building. Staff recommend that this would best be reviewed in connection with a more detailed preliminary design for the actual building being proposed. The applicant could apply for a Development Permit Variance (**DVP**) during the DP process for the apartment building, with the required public notification and opportunity to comment, once the development proceeds to that point and building plans have been prepared. Viewing plans for how the building would be articulated, for example by stepping back portions of upper storeys, would help Council and the community visualize the impact of the development on this corner.

Alternatively, Council could grant the requested additional height outright in the zoning and rely on the form and character DP guidelines to ensure an acceptable building results from the DP process (see **Option #6** at the end of this report). To provide more assurance to Council, the applicant has suggested willingness to include a provision about the height within the restrictive covenant (see also **Option #7** at the end of this report). Both options 6 and 7 would involve review and approval of detailed plans by Council at a later point, but would not result in notification and public input to Council prior to making a decision on approving the building design.

These options 6 and 7 are presented to enable the applicant to make a case for Council to consider and, at Council's direction, could be easily incorporated as the application moves forward without delay in proceeding to a public hearing.

Outdoor Space and Setbacks:

The applicant is requesting an exemption for the proposed apartment on Lot 16 from the Outdoor Recreation/ Amenity Space required in the Definition of "Multiple Family Residential". This should be viewed in context with the amenities being offered and the proximity to the Ucluelet Community Centre, Big Beach Park and the schools. If Council were to earmark a portion of the amenity contribution for upgrades to recreation facilities (e.g., additional play equipment in an appropriate nearby public location), it could arguably satisfy the intent of the outdoor recreation space in a way that is accessible to the whole community.

The proposed addition of 10m and 8m setbacks along the property lines of the lot should be achieved by way a green space covenant (S.219 restrictive covenant, as noted in the recommended

6

motion #5 above). The 10m dedicated greenspace buffer on the east side would also increase the open space and vegetation surrounding the apartment building.

The proposed new rental apartment building would be a very positive addition to the housing supply in the community. At the same time, the location at the corner of Marine and Matterson opposite the UCC is a significant crossroads location at the approach to Big Beach. The building will become a landmark in the community and the overall height - and how the massing of the building is handled in the final design - will have a significant influence on the character of this corner of the community. Balancing these elements is critical when deciding on the appropriate degree and timing of community input, and the degree of control in Council's decision making on this key aspect of the development proposal.

4.2. <u>Single Family Residential:</u>

Along Marine Drive, an area of R-1 zoned single family lots is proposed, north of "the Ridge" and proposed new park, extending north to the new road entrance. These lots would not be accessed from Marine Drive; the proposed 10m greenspace covenant would ensure driveway access would be from the new internal road (see recommendation **5(d)** above).

These proposed larger lots would have the permitted uses currently allowed in the R-1 zone: Single-Family Residential as the principal use and either secondary suite or bed and breakfast as secondary uses, along with home occupation. As proposed, these half-dozen lots could therefore include the ability to provide short-term rental (B&B) accommodation. Recent sales and development on single-family lots in Ucluelet have shown that new construction is leaning more and more toward developing the short-term rental units as a key part of the house. This is placing upward pressure on property values.

B&B units being built in new homes are no longer a bedroom down the hallway within a home; they are generally being constructed as self-contained units with separate external entrances, more akin to motel suites. It is highly likely that most if not all of the proposed R-1 lots would contain one to three B&B units, and this potential impact should be considered when considering the development's overall density.

As a small portion of the overall development, and in this particular location on Marine Drive (with other short-term rental accommodation nearby and with proximity and views to Big Beach), staff recommend that the proposed R-1 lots are a supportable component in the mix of other housing types being proposed.

4.3. Infill Single Family Residential:

In the centre of Lot 16, approximately 30 compact new single-family lots are being proposed. A new R-6 Infill Single Family Residential zoning designation would be created by Bylaw No. 1284. The new R-6 zoning provisions would accommodate the lots shown in the Concept Plans, while providing flexibility to adjust the specific layout of individual lots as the development proceeds further through the subdivision process.

A 10m park dedication is proposed to maintain a treed greenspace buffer between the new single-family lots on Lot 16 and the adjacent homes on Victoria Road. This aligns with the original commitment to provide a 10m buffer which was part of the density bonusing framework for the CD-2 zone (please see **Appendix 'D'** for more detail on the somewhat confusing history of the prior zoning).

Some key components of the new draft R-6 zone:

7

- the list of permitted uses, as drafted, are purely residential with no short-term accommodation;
- o minimum, maximum and maximum average lot sizes are defined, which would result in a mix of lot areas within a range between $360m^2$ and $600m^2$;
- accessory uses include secondary suite or a detached accessory residential dwelling unit
 (a.k.a., cottage) on lots larger than 480m². Combined with the maximum lot average
 regulation this will ensure some mix among the housing units developed within this new
 neighbourhood;
- the Floor Area Ratio of 0.35 is equal to the current R-1 zoning regulations which apply in adjacent existing neighbourhoods, but if additional accessory housing units are included the F.A.R. is increased under the R-6 zoning to 0.5 – creating an incentive to develop more housing rather than larger houses;
- o front setbacks are reduced along the new internal roads, but a greater setback is maintained in front of portions of a building with a garage door (so that a parking space is maintained on the driveway without overhanging the property line and sidewalk); and,
- maximum height for the main house would be 8.5m and for an accessory building would be 5.5m (same as in the R-1 zone), but for an accessory residential dwelling unit would be 7.5m. The 7.5m height is intended to allow for a small dwelling above a garage, but still be somewhat secondary in appearance to the slightly higher main house.

The new R-6 zone, and this proposed new neighbourhood of lots, would be the first area in Ucluelet where accessory cottages are widely permitted. As noted above, the lot area regulations would ensure that not every lot could have a cottage – at least one or two would be too small to permit that additional use, ensuring that the mix includes some modest homes on compact lots without the addition of a rental unit.

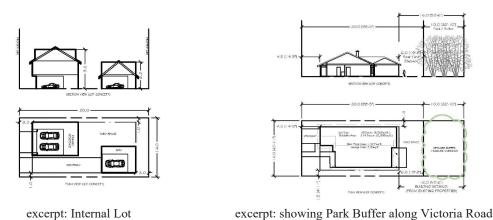


Figure 5 - excerpts from application site plan showing possible infill single family lot options

8

A new neighbourhood of compact yet livable residential houses, with the ability to include an attached or detached extra long-term rental unit as a mortgage helper, would be a positive addition to the community. The detached cottage is similar to a secondary suite in size and use, but provides a different form with a bit of separation, privacy and often more outdoor private space.

Inclusion of short term rentals:

The applicant is requesting that the zoning also include the ability to have some short-term rentals within the permitted uses, for those internal lots which do not back onto the green buffer adjacent to Victoria Road. The draft Bylaw No. 1284 has not been written to accommodate this use, and staff are not recommending that including this portion of commercial accommodation is a benefit to the affordability or livability of the community. As noted above, a limited amount of short-term rentals within the half-dozen R-1 Lots along Marine Drive does provide for some of that commercial accommodation and added real estate value.

As part of ongoing work to develop a housing strategy for Ucluelet, Council has indicated a priority in looking at opportunities to increase housing choices and supply. Adjusting regulations to allow new forms of accessory dwelling units in existing residential areas is a policy area staff are working on. The work to develop the new R-6 zoning regulations starts to give shape to how such regulations could unfold. The draft regulations are aimed at providing an opportunity, and incentive, to create additional and more diverse housing supply within town - while also maintaining a density, character and adequate separation to maximize quality of life for residents.

As part of the broader housing discussion, tools such as an Intensive Residential Development DP area will be explored. This could include guidelines to improve privacy between adjacent properties when adding accessory units, and to ensure that adequate off-street parking is located in ways that also maintain a pedestrian-friendly streetscape and protect the supply of on-street public parking.

If Council wishes to include short term rentals as an option within the central portion of the R-6 zoned land, draft Bylaw No. 1284 could be amended as noted at the end of this report (see **Option #8** and **Appendix 'B'**), prior to the bylaw moving forward to a public hearing.

4.4. Townhomes:

The applicant is proposing that the south end of Lot 16 be designated for 28 townhomes. This presents yet another housing type and would add diversity to the community housing supply. Townhomes provide ground-oriented housing at a different price point than detached single-family homes. The draft Bylaw No. 1284 would designate this portion of the site as R-3 High Density Residential, with site-specific regulations R-3.8.1(4) and (5) to define the maximum density and setbacks as proposed.



Figure 6 – preliminary section through Townhome site

9

The Concept Plans presented with the application show the access to the townhome site from Victoria Road near the intersection with Marine Drive. As noted in the discussion of access and circulation, below, staff recommend that the road access would be more appropriate from the new internal road. This change can be made as the development moves forward through subsequent stages of subdivision and DP approval (see recommendation **5(f)** above).

4.5. Access and Circulation:

The Concept Plans show two closed, dead-end road loops. The first would provide access to the new single-family lots from a single connection to the existing road network at Marine Drive (highlighted in red in **Figure 7**, below). The second loop would provide access to the townhouse strata from a connection on Victoria Road through an existing municipal road right-of-way approximately 17m (55 ft) from the corner of Marine Drive.



Figure 7 - Road access and circulation.

Staff are recommending that a better road pattern would connect the new public road through Lot 16 from the access on Marine Drive through to Victoria Road at another existing section of municipal road right-of-way 63m (200 ft) further north (highlighted in blue in **Figure 7**, above, and noted in recommendation **5(e)** at the outset of this report). The connection to the townhouse strata would be from this new section of public road. This pattern of connecting the street through the site, rather than creating a pair of closed loops, has advantages for traffic flow, neighbourhood connectivity and emergency access. By moving the new intersection with Victoria Road further north away from Marine Drive, it would also avoid potential conflicts at the existing intersection.

The applicant has expressed that either approach would be acceptable and is not pushing for one option over the other.

10

The layout of new roads and underground utilities is engineered and reviewed as part of the subdivision process, and must fit with existing infrastructure and meet acceptable safety standards. Staff raise this issue because the location of new roads connecting to existing neighbourhoods tends to be a point of great interest, and any potential changes in traffic patterns can become a point of concern. Being transparent about the options at the outset, and the recommended approach to how this new neighbourhood could fit within the network of Ucluelet's streets, will allow the public to comment as part of the public process as this proposal moves forward.

4.6. <u>Public amenities:</u>

The applicant is proposing to contribute the following amenities with the proposed development:

4.6.1. Park Space:

The applicant is proposing to dedicate a 1,300m² park space with an ocean view. The proposed park is valuable real estate; the offer to create the park in this position for the public to be able to enjoy the views, and connect a pathway through the site allowing easy access to Big Beach, is of great community benefit. The park space would also act as a green break between "the Ridge" development and the proposed new single-family lots along Marine Drive.

Also proposed is a 10m treed buffer park space behind the existing Victoria Road residential properties (see Concept Plans). This greenbelt would provide separation between the back yards of existing residential properties and the back yards of the proposed new lots. The 10m vegetation buffer meets the intent of the 2006 amenity framework for the existing CD-2 zoning of Lot 16.

4.6.2. Financial Contribution

The applicant is proposing a financial contribution to the District of Ucluelet of \$1,000 per multi-family unit or single-family lot, which for the proposal presented would total \$112,000. As noted above, this contribution (or a portion), could be earmarked for outdoor recreation facilities. It could also be used to accelerate paydown of the municipal debt on the UCC, be put toward creating pedestrian improvements, etc.; this is a discretionary decision of Council on what would most benefit the community.

Proposed amenity contributions are difficult to compare between developments. One of the amenities promised in the original Big Beach Estates development was a new public swimming pool and fitness facility, which was to be privately owned and maintained. The details of how that would be viable were not worked out at the time. This is a new development and should be viewed in its current context.

It is a reasonable expectation that a development proposal should present a net benefit to the community. The provision of needed housing and desired green spaces are part of that equation.

The expense of constructing the development should be covered by the developer. As the development process proceeds, confirmation of the extent to which the developer will cover the following costs should be confirmed:

 pathways, trails and landscaping not specifically mentioned in Ucluelet's subdivision servicing bylaw;

11

- park furniture or equipment (benches, play or recreation equipment, waste receptacles, signage, etc.);
- landscaping of boulevard and park spaces, and degree of finish (i.e, natural spaces vs. manicured).

These items also clearly benefit the development itself, but confirmation of the level of development of these public facilities would benefit the public review of the proposal.

4.6.3. One Single-Family Residential Lot

The applicant is proposing to transfer ownership to the District of Ucluelet one small serviced residential lot. The applicant estimates the value of this contribution at \$90,000 to \$100,000.

4.6.4. Rental Housing Agreement

Although not claimed as an amenity by the applicant, the creation of a rental tenure apartment building is clearly a sizeable benefit to the community. The applicant has stated that they will guarantee by covenant a rental-only tenure of the apartment property and that it will be the first phase of the development. Rental housing is one of the most critical needs in the Ucluelet housing spectrum.

The balance of all aspects of the development proposal should be weighed as a whole when considering whether the development presents a net public benefit to the community.

4.7. Services

The applicant has been in discussion with planning and public works staff, and the municipality's consulting engineering firm, to understand the servicing requirements. The developer needs to understand the connection between four things to have a clear picture of the viability of the project:

- the cost of off-site utility works (water and sewer) which would be necessary to serve the proposed development;
- what portion (if any) of those works would overlap with charges due under the Development Cost Charge bylaw (and therefore reduce the total DCC's payable);
- iii. the total land and cash amenity contributions offered and accepted by Council as part of the rezoning; and,
- iv. the uses and densities which might be approved by the rezoning.

Based on a DCC Summary from the applicant's engineer, the applicant confirmed on January 13, 2021, that the amenity contribution being offered with the current application is as described above.

4.7.1. Onsite Services

Onsite services such as roads, storm drainage, pedestrian walkways and boulevards, water, sewer, hydro, and phone/data utilities will be required as part of any future subdivision.

4.7.2. Offsite Services

The offsite service considerations for this property are complex. The property currently does not have adequate water pressure to allow for appropriate fire protection. The current

12

downstream sewer system capacity could not accept the proposed densities. For this discussion we will break down the two main issues of water and sewer:

4.7.3. Water

The proposed development will not have the required fire flows and peak hour pressure with the existing in-ground infrastructure. A check valve installation at the intersection of Matterson Drive and Victoria Road and a watermain upgrade on Victoria Road are required to provide adequate water service for the proposed development.

4.7.4. Sewer

The Victoria Road pump station and the forcemain beyond are currently close to, if not at capacity. In order for the further development to proceed in this area, this station would need to be bypassed and the sewage volume from the Marine Drive pump station must be diverted and picked up at the newly installed gravity piping located on Otter Street, just off Peninsula Road. This project is called the Matterson Bypass, and is identified as a future project within the Sewer Master Plan.

Servicing costs:

To help facilitate this development the District's engineering consultant reviewed the Matterson Bypass project and created a Class 'D' estimate (with 30% contingency). On September 24, 2020, Koers Engineering submitted this Class 'D' estimate with an estimated total construction cost (excluding Engineering & GST) of \$725,000. This bypass would also leave a gravel path parallel to Matterson Drive that could be a safer pedestrian route if it were to be paved (rather than the current route that runs on the road shoulder).

As these the water and sewer servicing costs affect the viability of the proposed development, Planning Staff have worked with the developer to review whether or not these expenditures overlap projects within the Development Cost Charges (**DCC**) program and if so, how that affects the DCC's charged as the development builds out.

The District's engineering consultant was asked to review the Ucluelet DCC program, to confirm whether these projects align with the DCC project list. The following statement was submitted by Koers & Associates Engineering Ltd on November 16, 2020:

"Water

If the Check Valve was installed at Matterson and Victoria, then the Matterson Pressure Zone Requirement would be satisfied and it could be removed from the DCC list. However the watermain improvement on Victoria is directly due to the development and shouldn't be considered a DCC.

Sanitary

The development requires the existing 150mm PVC forcemain to be extended to Otter Street. However this forcemain if constructed should be a 300mm via main to suit future growth in the District. The DCC noted funding for local station improvements and forcemains are essential to pump stations so we could loosely consider the forcemain as part of this project. It should be noted that the Matterson Road forcemain has been identified in the Sanitary Master Plan (300mm dia) with a Draft Report scheduled for the first week of December. An option for the District would be to consider funding the increase in cost of the pipe material between 300mm and 150mm dia. for the forcemain

13

as the excavation and surface restoration costs are similar for both pipe diameters. Alternately if the developer proceeds with a 150 mm dia. forcemain, the District should plan to install a duplicate main at a later date to meet future demands."

The municipal solicitors were asked to confirm the legal framework by which DCC projects completed by a developer could be "credited" toward a development. Discussion with the applicant and the developer's engineering consultant in December, 2020, confirmed that the following costs would advance the DCC program and would not be charged toward the development:

- Watermain check valve estimated maximum water DCC credit available \$100,000.00
- Sanitary sewer extension estimated maximum sanitary DCC credit available \$489,000.00

The above cost estimates can be confirmed by the District's engineers as the project design is developed in more detail and class 'A' cost estimates are provided. The mechanism for tracking and ensuring the water and sewer servicing costs are "credited" when charging DCC's on the various areas of the Lot 16 development will need to be clarified as the project proceeds, and prior to subdivision.

5. <u>Time Requirements - Staff & Elected Officials:</u>

Should this application proceed, staff time will be required to process the bylaw amendments (including giving notice of a Public Hearing), a Housing Agreement bylaw and covenant. Future DP and possibly DVP application(s) would also be seen by Council. Subsequent applications would be expected for subdivision and, ultimately, individual building permits.

Coordination and review of on and off-site infrastructure would also involve both staff and the District's consulting engineers as the development proceeds.

6. <u>Financial Impacts:</u>

The Development Cost Charges for the new development will be collected at the time of building permit issuance on a per unit basis for the multi-family portions, as set out in the municipal DCC bylaw. DCC's would also be payable for the new single-family lots at the time the final subdivision approval is granted for each new lot.

Amenity contributions are discussed above. Off-site servicing costs would be borne by the developer. Some additional costs, for extra work to provide public improvements already identified by municipal infrastructure master plans, should be budgeted to align with the timing of the developer's installation of infrastructure. Two notable items are:

- increasing the pipe size on the Matterson Bypass sewer forcemain (est. cost \$137,000). It
 would be cost effective for the District to pay for up-sizing the pipe to handle the entire
 future capacity of this line.
- o additional design and paving costs to place an asphalt multi-use path atop the new sewer forcemain alignment parallel to Matterson Drive (est. cost \$100,000). This would provide the improved pedestrian and bicycle connection along Matterson envisioned as the "coast-to-coast connector" in the Parks and Opens Space master plan. The most cost-effective installation of the pathway would be if coordinated with the sewer line installation.

14

7. Policy or Legislative Impacts:

The development of Lot 16 for a mix of residential uses is consistent with Ucluelet's Official Community Plan. The draft zoning amendment bylaw presented with this report is being recommended for Council to consider to advance this significant proposal to a public hearing.

As discussed above, and noted in the options below, the applicant wishes to request additional height for the proposed apartment building and inclusion of additional short-term rental uses within the central portion of the new single-family lots. The options 6, 7 and 8 below have been crafted so that, should Council choose to support either of those requests by the applicant, the bylaw could be amended before being sent to a public hearing to gather public comment.

Should the application proceed, staff would also prepare a Housing Agreement bylaw for Council to consider to enable the rental apartment commitments to be secured prior to the apartment lot being finally approved.

Conclusion and Options:

The zoning amendment that is recommended strives to represent the best interests of the community with a residential focus on this key property while allowing for the densities contemplated in the applicant's concept plan. It is worth re-stating that this is a significant housing proposal for Ucluelet. The diversity of housing types being proposed for Lot 16 includes all of the following:

- o rental apartments;
- o ground-oriented townhomes;
- o single-family homes on large lots;
- o medium single-family homes on compact lots;
- o small homes on small lots;
- o secondary suites, and,
- detached accessory residential cottages.

Staff recommend that the zoning amendment bylaw prepared in response to this proposal receive first and second reading and be advanced to a public hearing to allow for community input, as laid out in the recommendations 1 through 5 at the outset of this report.

Alternatively, Council could consider the following:

- **6.** prior to second reading (and in place of recommended motion #4, above), amend the draft Bylaw No. 1284, 2021, by inserting under text amendment C the following into the new text for site specific Other Regulations under R-3.8.1(1):
 - "c.) the maximum height is 16m (52 ft)";

or,

7. alternatively (also in place of recommended motion #4, above), amend the draft Bylaw No. 1284, 2021, as in recommendation #6 but also add the following to the restrictive covenant at the end of recommended motion #5:

15

"j.) despite the zoning of proposed Lot 'A', the maximum building height be limited to 11m (3 storeys) unless first approved by the District Council upon submission of detailed architectural plans";

and/or,

8. prior to second reading, amend the draft Bylaw No. 1284, 2021, by inserting (under text amendment B) *Bed and Breakfast* into the list of permitted secondary uses in the new R-6 zone under R-6.1.1(2) specific to the area of Lot 16 Marine Drive as shown in Appendix B to the staff report of March 23, 2021;

or,

9. Council could provide alternative direction to the applicant and/or staff.

Respectfully submitted: Bruce Greig, Manager of Community Planning

John Towgood, Planner Rick Geddes, Fire Chief

Warren Cannon, Superintendent of Public Works Donna Monteith, Acting Chief Administrative Officer

16

Appendix A

DISTRICT OF UCLUELET

Zoning Bylaw Amendment Bylaw No. 1284, 2021

A bylaw to amend the "District of Ucluelet Zoning Bylaw No. 1160, 2013". (Zoning amendments for the proposed development of Lot 16 Marine Dr).

WHEREAS Section 479 and other parts of the *Local Government Act* authorize zoning and other development regulations;

NOW THEREFORE the Council of the District of Ucluelet, in open meeting assembled, enacts as follows;

1. Text Amendment:

The District of Ucluelet Zoning Bylaw No. 1160, 2013, as amended, is hereby further amended as follows:

- **A.** By amending within <u>Division 300 General Prohibitions and Regulations</u>, <u>Section 306 Building s & Structures Setbacks and Siting</u>, such that "R-6" is added to the list of residential zones to which Section 306.3(7) applies.
- **B.** By adding a new Residential zone, to Schedule B The Zones that directly follows R-5 Zone Compact Single Family Residential such that the new section reads as follows:

"R-6 Zone - INFILL SINGLE FAMILY RESIDENTIAL

This Zone is intended for single family residential development providing for a mix of compact lots sizes and housing options, with additional accessory residential dwelling unit uses on the larger lots.

R-6.1 Permitted Uses

- R-6.1.1 The following uses are permitted, but *secondary permitted uses* are only permitted in conjunction with a *principal permitted use*:
 - (1) Principal:
 - (a) Single Family Dwelling
 - (2) Secondary:
 - (a) Home Occupation
 - (b) The following additional *secondary permitted uses* are only permitted on lots of 480m² area or greater:

District of Ucluelet Zoning Bylaw Amendment Bylaw No. 1284, 2021

Page 1

- (i) Secondary Suite; or,
- (ii) Accessory Residential Dwelling Unit

R-6.2 Lot Regulations

R-6.2.1	Minimum Lot Size:	360 m ² (3,875 ft ²)
R-6.2.2	Maximum Average Lot Size	480 m ² (5,167 ft ²)
R-6.2.3	Maximum Lot Size:	600 m ² (6,458 ft ²)
R-6.2.4	Minimum Lot Frontage:	10 m (33 ft)

R-6.3 Density:

R-6.3.1 Maximum Floor Area Ratio: 0.35

R-6.3.2 Maximum Floor Area Ratio with secondary suite

or accessory residential dwelling unit 0.

R-6.3.3 Maximum Lot Coverage: 45%

R-6.4 Maximum Size (Gross Floor Area):

R-6.4.1 Principal Building: n/a

R-6.4.2 Accessory Buildings: 90 m² (968 ft²) combined total

R-6.5 Maximum Height:

R-6.5.1	Principal Buildings & Structures:	8.5 m (28 ft)
R-6.5.2	Accessory Buildings & Structures:	5.5 m (18 ft)
R-6.5.3	Accessory Residential Dwelling Unit:	7.5m (25 ft)

R-6.6 Minimum Setbacks:

R-6.6.1 The following minimum setbacks apply, as measured from the *front lot line*, rear lot line and side lot lines(s), respectively:

	(a) Front	(b) Rear Yard	(c) Side Yard –	(d) Side Yard –
	Yard	Setback	Interior	Exterior Setback
	Setback		Setback	
(1) Principal	3 m (9.8 ft)	3 m (9.8 ft)	1.5 m (5 ft)	2.5 m (8.2 ft)
(2) Garage face	6m (19.6 ft)	n/a	n/a	n/a
(3) Accessory		3m (9.8 ft)	1.5 m (5 ft)	2.5 m (8.2 ft)

R-6.6.2 In addition, no *accessory building* may be located between the front face of the principal building and the street."

C. By adding the following subsection to section R-3 in alphanumerical order, as follows:

"R-3.8 Other Regulations

- R-3.8.1 Notwithstanding other regulations in this bylaw, on the R-3 zoned portions of the lands legally described as Lot 16, District Lot 281, Clayoquot District, Plan VIP76214 except part in plans VIP80735, VIP83067 and VIP86140: PID 025-812-823 (Lot 16 Marine Drive), the following regulations apply:
 - (1) on proposed Lot 'A' (Apartment site) subject to registration of a Housing Agreement to the satisfaction of the District restricting the use of multiple family residential dwelling units to rental tenancy and prohibiting strata conversion;
 - a.) the lot is exempt from the minimum useable outdoor recreation space requirement found in the definition of *multiple family residential* in section 103; and,
 - b.) the maximum density is 48 units (83 units per hectare);
- (2) on proposed Lot 'A' the minimum setbacks for principal buildings from adjacent lot lines shall be as follows:
 - a.) from Matterson Drive: 8m (26ft)
 - b.) from Marine Drive: 10m (33 ft)
 - c.) from all other lot lines: 6m (20 ft)
- (3) on proposed Lot 'A' the maximum floor area of an individual multiple family dwelling unit is $77m^2$ (825 ft²);
- (4) on Proposed lot 'B' (Townhome site) the maximum density is 28 units (20 units per hectare);
- (5) on proposed Lot 'B' the minimum setbacks for principal buildings from external lot lines shall be 10m (33 ft)."; and,
- **D.** By deleting subsection CD-2A.1.6 from the regulations under the CD-2 Zone BIG BEACH.

2. Map Amendment:

Schedule A (Zoning Map) of District of Ucluelet Zoning Bylaw No. 1160, 2013, as amended, is hereby further amended by changing the zoning designation of Lot 16, District Lot 281, Clayoquot District, Plan VIP76214 except part in plans VIP80735, VIP83067 and VIP86140 (PID 025-812-823) from CD-2 Zone (Big Beach), Subzone "CD-2A.1.6 Big Beach Estates", to areas designated as "R-1: Single Family Residential", "R-3: High Density Residential" and "R-6: Infill Single-Family Residential" as outlined in black on the map attached to this Bylaw as Appendix "A".

3. Citation:

Corporate Officer

This bylaw may be cited as "District of Ucluelet Zoning Amendment Bylaw No. 1284, 2021".

READ A FIRST TIME this day of , 2021.

READ A SECOND TIME this day of , 2021.

PUBLIC HEARING held this day of , 2021.

READ A THIRD TIME this day of , 2021.

ADOPTED this day of , 2021.

CERTIFIED A TRUE AND CORRECT COPY of "District of Ucluelet Zoning Amendment Bylaw No. 1284, 2021."

Mayco Noël	Joseph Rotenberg	
Mayor	Corporate Officer	
THE CORPORATE SEAL of the District of Ucluelet was hereto affixed in the presence of:		
Joseph Rotenberg		

District of Ucluelet Zoning Bylaw Amendment Bylaw No. 1284, 2021

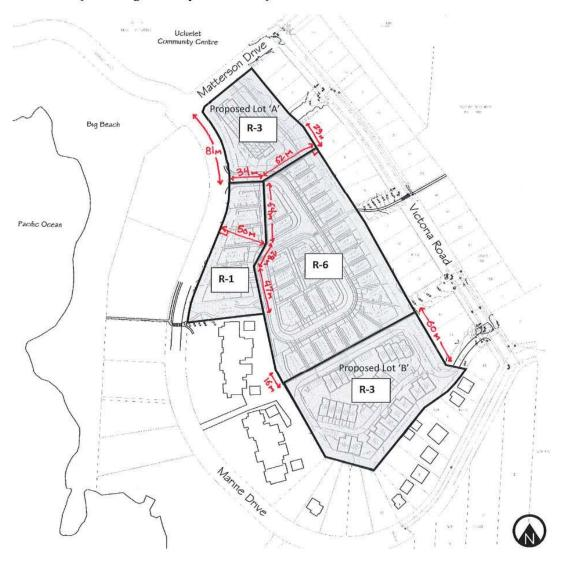
Page 4

APPENDIX 'A' to District of Ucluelet Zoning Amendment Bylaw No. 1284, 2021 (Lot 16 Marine Drive)

From: CD-2A.1.6 Big Beach Estates

To: R-1 (Single Family Residential);
R-3 (High Density Residential); and,

R-6 (Infill Single-Family Residential) as shown:



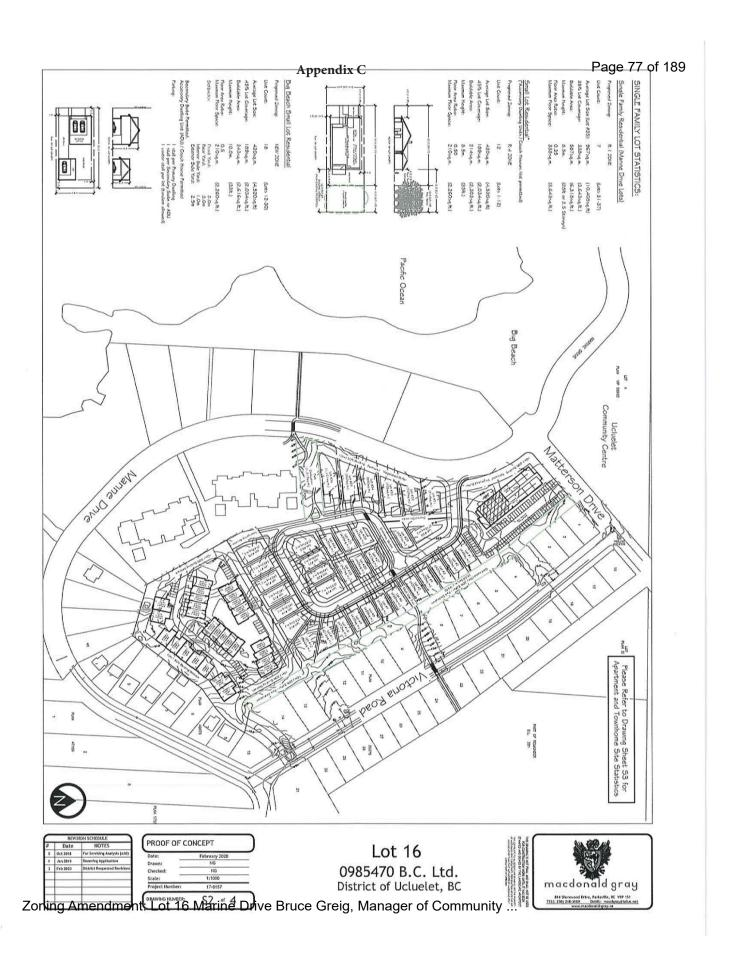
District of Ucluelet Zoning Bylaw Amendment Bylaw No. 1284, 2021

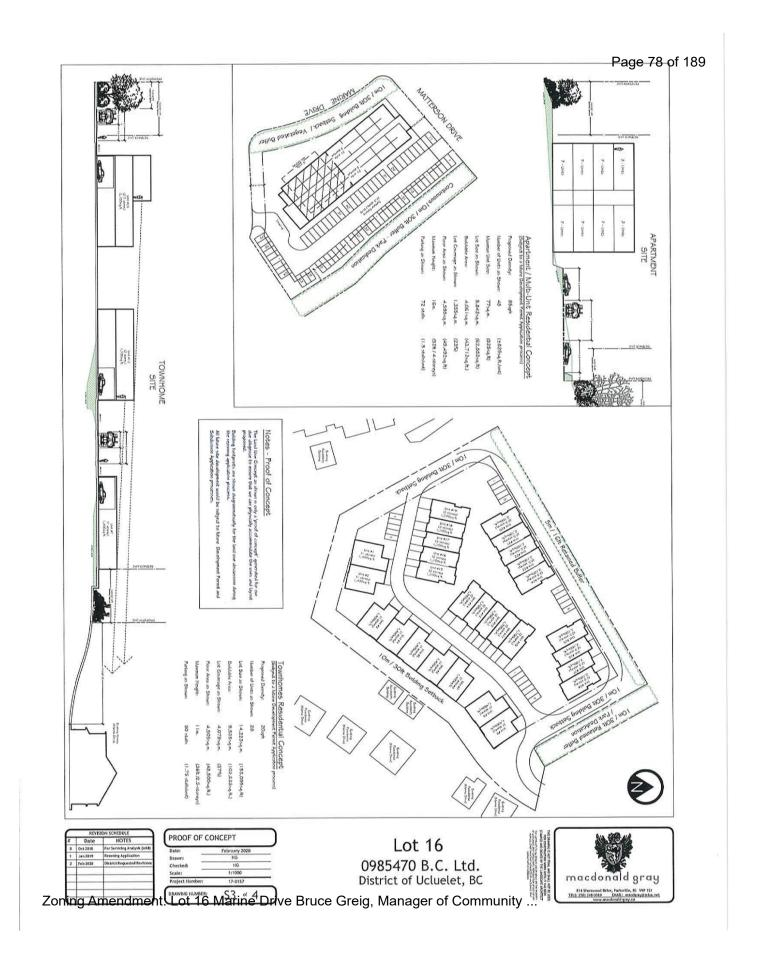
Page 5

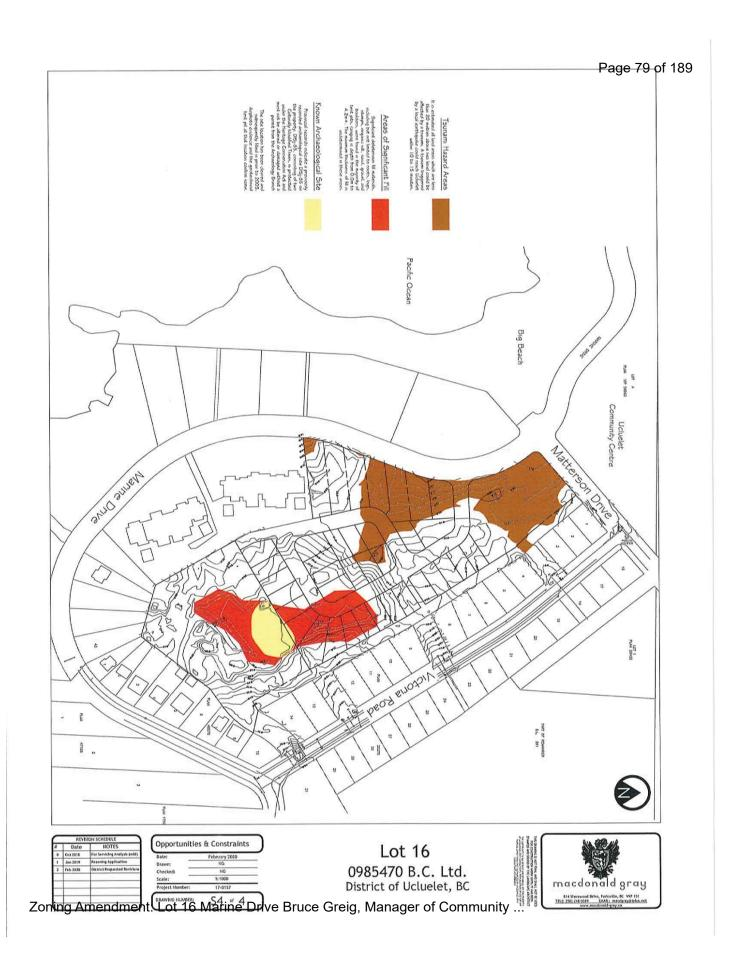
Appendix B (Optional: additional B&B use)

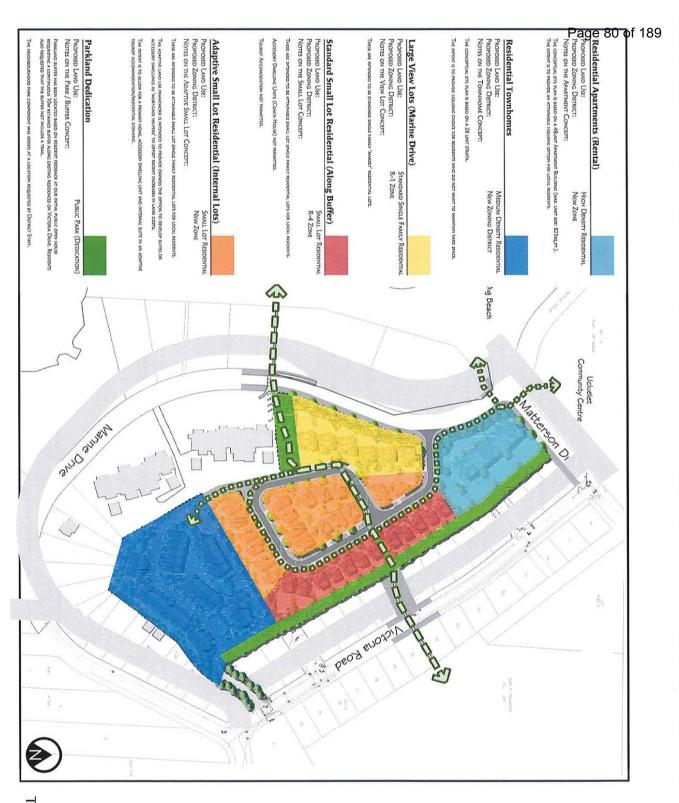
R-6.1.1(2)(c) On lots created within the following area (of Lot 16 Marine Drive), *Bed and Breakfast* is also a permitted secondary use:



















October 27, 2020

To Whom It May Concern:

Introduction

The property ownership group (Owners) submitted a Zoning Amendment Application to the District of Ucluelet (District) in February of 2019 for the Lot 16 property. The Owners currently hold and manage a number of rental buildings on Vancouver Island. Through our recent discussions with District Staff, it was suggested that further confirmation and clarification of our intent to develop rental housing on the northern portion of the property should be formalized in a Letter of Intent on our corporate letterhead. This letter is intended to provide additional assurance to the District of Ucluelet Council that it is our intent to develop a 4-storey, \pm 48 unit, rental apartment building on Lot 16 as outlined in our Zoning Amendment Application.

Purpose

This Document is intended to outline the basic terms to be used in a future Housing Agreement between 0985470 B.C. LTD., of Nanaimo, B.C. and the District of Ucluelet. The terms in this Document are not comprehensive and it is expected that additional terms may be added, and existing terms may be changed or deleted. The basic terms are as follows:

Statement of Intent

The Owners agree to establish a density bonusing structure through the District's Zoning powers under Section 482 of the *Local Government Act* (LGA) to encourage the provision of market residential rental units; or,

To execute a Housing Agreement after 3rd Reading of the proposed Zoning Bylaw Amendments as a condition of 4th Reading and Bylaw Adoption. All obligations as indicated in the future Housing Agreement would be formally registered on the Property Title prior to 4th Reading.

Mezzanine Floor
6421 Applecross Road

t 250 390 505

fx 250 390 507

Zoning Amendmental Lot 16 Marine Drive Bruce Greigs Manager of Community logments Inc.



In either scenario, the Housing Agreement would be registered on the property Title as a condition of future development binding current and future property owners, to the following conditions:

- The units will be occupied solely as market residential rental units;
- The units may not be converted to a building strata.

This Document accurately reflects the Owners understanding of the proposed terms of a Housing Agreement between the District and the Owners, subject to the success of our current Zoning Amendment Application proposal for the Subject Property in its entirety.

LANCE MCNABB

Lot 16 Ucluelet

Zoning Amendment Application: Planning Framework Report



Zoning Amendment: Lot 16 Marine Drive Bruce Greig, Manager of Community ...

Updated Application - July 2020

Zoning Amendment: Lot 16 Marine Drive Bruce Greig, Manager of Community ...

TABLE OF CONTENTS SUBSOIL DATA......5 4.2 DISTRICT OF UCLUELET BYLAW NO. 1160, 2013......9 5.0 PROPOSED LAND USES11 6.0 REGULATORY STATUS.......16

1

macdonald gray

Lot 16 Ucluelet | Zoning Amendment Application: Planning Framework Report

10.1 PUBLIC MEETING SUMMARY	
11.0APPENDIX 'A' - WATER & SANITARY SEWER NETWORK	
12.0 APPENDIX 'B' - TRANSPORTATION NETWORK	25
13.0 APPENDIX 'C' - COAST TO COAST CONNECTION	26
14.0 APPENDIX 'D' - ZONING MAP	27
15.0 APPENDIX 'E' - OCP LAND USE DESIGNATIONS	28
16.0 APPENDIX 'F' - DEVELOPMENT PERMIT AREAS	29
17.0 APPENDIX 'G' - TSUNAMI SAFE ZONES	30
18.0 APPENDIX 'H' - PARKS	31
19.0 APPENDIX 'I' - GOOGLE AIRPHOTO	32
20.0 APPENDIX 'J' - SUMMARY - PUBLIC OPEN HOUSE	33
21.0 APPENDIX 'K' - SERVICING REPORT	34
22.0 APPENDIX 'L' - GEOTECHNICAL REPORT	35

2

Lot 16 Ucluelet | Zoning Amendment Application: Planning Framework Report

February 10, 2019

John Towgood District of Ucluelet 200 Main Street Ucluelet, BC VOR 3A0

Attention: John Towgood

Re: Zoning Amendment Application - Lot 16 Ucluelet

MacDonald Gray Consultants has been retained by the property owners to provide planning services in support of a Zoning Amendment to 'the land' described as Lot 16 within the District of Ucluelet, British Columbia.

The property owners and our project team have worked collaboratively with District Staff and local area residents to expand upon the community's vision as expressed in the Official Community Plan. We heard from neighbouring residents that there was a strong desire to provide a variety of attainable housing forms for local residents, while preserving existing landscape buffer spaces, and mitigating increased vehicular traffic on local roads.

This community vision has been integrated into our natural systems based design process, which is a collaborative approach to site planning. Environmental, physical and architectural considerations have been woven together to create a Land Use Concept, which is the basis for our Zoning Amendment proposal.

The Land Use Concept shown today is a 'proof of concept' generated for our due diligence to ensure that we can physically accommodate the uses and layout proposed. This plan has everything we felt there is a need for in Ucluelet with some adaptive planning frameworks applied.

The resulting 'Lookout' neighbourhood concept offers the District of Ucluelet a unique opportunity to realize a compact and complete residential node with an appropriate mix of attainable housing forms, while respecting the existing neighbourhood concerns and maintaining the form and character of adjacent tourist commercial properties.

The proximity of the neighbourhood to community amenities like Big Beach Park, Wild Pacific Trail, Coast to Coast Trail and the Ucluelet Community Centre is ideal. When you add the fact that the Village Square Core area is within walking distance, this makes the area an ideal location for future residents to enjoy the benefits of a west coast lifestyle. We are looking forward to continuing our collaboration with District Staff and Council to create an example of appropriate neighbourhood development.

Sincerely,

Nigel Gray, MCIP, RPP, MBCSLA Principal Planner / Project Manager Macdonald Gray Consultants

3

macdonald gray

INTRODUCTION 1.0

0985470 BC Ltd. of Nanaimo, British Columbia is proposing a complimentary mix of multi-unit residential apartments, townhomes, small lot and single unit residential development on Lot 16. The property is 5.14hectares (12.6acres) in size.

The owner wishes to make an application to the District of Ucluelet (District) for the purpose of accommodating these new land uses on the parcel. This report and Zoning Amendment Application has been prepared based on a comprehensive review of the planning framework currently in place for the project site as well ongoing discussions with District Staff and neighbouring residents.

An opportunity and constraints analysis was conducted based on existing site conditions including geotechnical realities, topographic features, existing vegetation and servicing considerations. These items are attached to this report in order to illustrate the findings of the opportunities and constraint analysis and a proposed development framework.



Figure 1 – Google Maps Air Photo Excerpt (Property Outlined in White)

2.0 SITE DESCRIPTION

2.1 **TOPOGRAPHY**

Contours have been interpolated from two sources (a topographic survey plan prepared by Newcastle Engineering and Lidar imagery. A Contour Plan, dated March 5, 2018, as_prepared by Newcastle Engineering Ltd. is attached to this application. Topography varies from moderately sloping to relatively flat with a grade break (ridgeline) running northwest to

4

southeast bisecting the site. Elevations range from a high point of 30metres (behind 'The Ridge' Development) to a low point of 15metres along Marine Drive toward the northwest corner of the lands.

2.2 SERVICING

An underlay of existing utilities is included in an Excerpt from Ucluelet OCP, Schedule 'A' – Water and Sanitary Sewer Network, attached as Appendix 'B'. A preliminary Servicing Report is included with this application, as prepared by Newcastle Engineering Ltd.

Off-site works required to adequately service the proposed land use will be constructed or bonded for through a Servicing Agreement as a condition of the Zoning Amendment. This is a common expectation of municipalities to ensure that the total cost of servicing the proposed land use and density is paid for by the developer. Local area residents will not incur any costs due to the rezoning. This approach also helps to mitigate real estate speculation.

2.3 SUBSOIL DATA

The owner has completed a Geotechnical Assessment of the Property. The report indicates, "From a geotechnical point of view, the land is considered safe for the use intended...". Please refer to the Geotechnical Assessment (report), as prepared by Lewkowich Engineering Associates Ltd., included with the application for additional detail.

2.4 EXPOSURE AND VIEWS

The site generally has a southwest exposure with strong view potential toward the Pacific Ocean to the south and west. The high point of the site may benefit from 360-degree views depending on site vegetation and the height of proposed structures.

2.5 SITE HISTORY / ARCHAEOLOGY

Provincial records indicate a previously recorded archaeological site DfSj-85 on the property. DfSj-85, consisting of two Culturally Modified Trees, which is protected under the Heritage Conservation Act and must not be altered or damaged without a permit from the Archaeology Branch.

The site location has been cleared and subsequently filled in prior to 2005. Airphoto evidence and the geotechnical test pit at that location confirm same.

3.0 LOCATION IN RELATION TO COMMUNITY FACILITES

3.1 FIRE PROTECTION

The Ucluelet Fire Dept is located at 1520 Peninsula Road. The Fire Hall is 450metres or a 2minute drive from the lands.

5

macdonald gray

3.2 POLICE

A Royal Canadian Mounted Police detachment is located at 1712 Cedar Road. The Detachment is 900metres or a 3minute drive from the lands.

3.3 HEALTH

The Ucluelet Health Centre is located at 1566 Peninsula Road. The Health Centre is 500metres or a 2minute drive / 7minute walk from the lands.

Tofino General Hospital is located at 261 Neill St, Tofino, BC. The Hospital is 41kilometers or a 39minute drive from the lands.

3.4 CANADA POST

A number of Canada Post community mailboxes will be required to accommodate development as build out occurs. Community mailboxes are currently present on Resort Drive adjacent to the property. The precise location of additional facilities will be coordinated with the District's Engineering Department.

3.5 TRANSPORTATION ROUTES

The lands are located directly adjacent to Matterson Drive, which is an existing looping collector road that connects to Peninsula Road. Peninsula Road is the primary arterial road through Ucluelet.

Multi-use pathways were recently installed along Marine Drive and Matterson Drive connecting the lands to the Village Square core area and waterfront parks. Extensions of the Wild Pacific Trail are also proposed along Marine Drive adjacent to the lands connecting to the proposed Matterson Drive multi use pathway. **Excerpt from Ucluelet OCP**, **Schedule 'D' – Transportation Network**, attached as **Appendix 'B'**.

3.6 PUBLIC TRANSPORTATION

BC Transit currently does not operate bus routes in close proximity to the lands and has not adopted plans for future service expansion in the surrounding neighborhoods.

The Ucluelet Bus Depot is located in Murray's Grocery at 1980 Penninsula Road. The Depot is 750metre or a 9minute walk from the lands. Tofino Bus provides intercity commercial bus service from this location.

3.7 COMMERCIAL SERVICES

The plan area is 500metres from Village Square core area services on Peninsula Road by way of a 5minute walk.

3.8 RECREATIONAL

The subject property is kiddle corner to Big Beach Park and the existing multi use pathways along Marine Drive (parallels the Wild Pacific Trail) and Matterson Road (portion of the Coast to Coast Connection route).

6

macdonald gray

Excerpt from Ucluelet Parks & Recreation Master Plan, Figure 6 – Coast to Coast Connection, attached as Appendix 'C'

The Ucluelet Community Centre is located directly across Matterson Drive. The Centre offers a wide array of programs from Latin dance classes to roller hockey and outdoor basketball courts.

Ucluelet Secondary is a 5minute walk from the site and provides a number of after-hours recreation activities including a running track, field space, basketball courts and a BMX park.

3.9 SCHOOLS

A number of elementary schools are within proximity of the lands including English and French Immersion programs. Based on the School District 70 information, school infrastructure is at or over capacity. Funding for additional school infrastructure would be bolstered by Development Cost Charges (DCC) associated with the project.

North Island College - Ucluelet Centre located at 1636 Peninsula Road is 750metres or a 9minute walk from the lands. The centre offers university transfer, diploma and adult basic education programs.

School	Grade	Walking	Driving	Current Enrolment
	Levels	Distance	Distance	/Trend
Ucluelet	K - 7	11 min	2 min	156
Elementary School		850m	850m	/ slight increase
Ucluelet	8 -12	6 min	2 min	160
Secondary School		450km	450km	/ decreasing

Table 1: Nearby Elementary Schools and Current Capacities (2018)

EXISTING LAND USE 4.0

The lands fall within the District of Ucluelet Municipal boundary. The current land use framework is described in the following sections.

4.1 DISTRICT OF UCLUELET BYLAW NO. 1160, 2013

An underlay of existing zoning is included in an Excerpt from District of Ucluelet Schedule A -Zoning Map, attached as Appendix 'D'.

The Zoning District is:

Comprehensive Development 2A (CD-2A.1.6) - Big Beach Estates

The Zoning Bylaw and language as it relates to the lands is quite convoluted. It is difficult to determine what language is in fact regulatory and legally binding to the development of the lands.

There are numerous anecdotal references to historical amendment processes, now defunct development plans and specific developers.

No base density is described within the CD-2A Zoning District regulations. We must assume that 7

there is a base density as not providing one would have the effect of sanitizing the lands of all potential development.

4.1.1 BASE DENSITY:

Based on our interpretation of Section 203, Comprehensive Development Zones, which "are provided for historical reference, interpretation and informational purposes only", we have had to make assumptions in our interpretations. The base land use and density available without the provision of both of the amenities described below appears to be as follows:

- 0.8 resort condo units per hectare;
- 40 square metres gross floor area of retail commercial and / or personal services per hectare;
- 40 square metres gross floor area of a public assembly (community use?) or recreational use per hectare.

4.1.2 AMENITY BASED DENSITY BONUS(ING):

The density bonus(ing) framework is based on a 15-20% parkland dedication/ amenity contribution, which is to be in the form of:

- A new swimming pool and fitness facility, which will be privately owned and maintained;
- A 10metre vegetation buffer abutting all existing residential lots in abutting Zones in order to provide a buffer between existing homes and the development in this zone.

Upon the provision of the amenities described above, available land use and density is increased as follows:

- Up to 76 resort condo units;
- 1,672 square metres gross floor area of retail commercial, personal services, or commercial recreation;
- Unlimited community use.

Table 2: Zoning & Land Use Densities

Zoning Districts	Permitted Land Uses	Planning / ha	Minimum Parcel Size	Maximum Density (units/ha)
CD-2A Base Density	Resort Condo	0.8 / ha	1,000sq.m.	4 condos
	Retail	40sq.m./ha	800sq.m.	205.6sq.m.
	Personal Services	40sq.m./ha	800sq.m.	205.6sq.m.
	Public Assembly	40sq.m./ha	800sq.m.	205.6sq.m.
8	1			

macdonald gray

Zoning Districts	Permitted Land Uses	Planning / ha	Minimum Parcel Size	Maximum Density (units/ha)
	Resort Condo	n/a	1,000sq.m.	76 condos
	Retail	n/a	800sq.m.	
CD-2A.1.6 Bonus Density	Personal Services	n/a	800sq.m.	1,672sq.m (combined)
bonos bensny	Recreational Services (Commercial)	n/a	800sq.m.	(combined)
	Community Use	n/a	n/a	n/a

4.1.3 RESORT CONDO LAND USE INTERPRETATIONS:

"Resort Condo" means a building, or group of buildings, providing two or more separate dwelling units, for commercial tourist accommodation use only, without the accessory uses commonly associated with or specifically permitted with hotels or motels. The building(s) must be on the same lot or within the strata plan;

"Dwelling Unit" means a self-contained set of contiguous habitable rooms, consisting of at least kitchen, sanitary (bathroom), living and sleeping rooms and facilities, in the same building;

"Commercial Tourist Accommodation" means the non-residential, daily or short- term (not exceeding 30 consecutive days) accommodation of paying guests, transient motorists, tourists or vacationers, as commonly associated with hotels, motels, resorts, vacation rentals, guest houses, hostels, bed and breakfasts, and campgrounds.

Land use adjacencies within District are described in the following sections. Table 3, below provides a brief overview of adjacent Zoning Districts.

4.2 DISTRICT OF UCLUELET BYLAW NO. 1160, 2013

An underlay of adjacent zoning is included in an **Excerpt from District of Ucluelet Schedule A – Zoning Map**, **attached as Appendix 'D'**. The adjacent Zoning Districts include:

Comprehensive Development (CD-2A)

The lands are included in the overall CD-2 zone plan which includes a mix of uses that include: hotel, neighbourhood pub, multi-family residential, resort condominiums and single family dwellings.

Single Family Residential (R-1)

"This Zone is intended for traditional low density single family residential development, with accessory uses providing a minimal impact on the surrounding residential neighbourhood."

9

macdonaldgray

Lot 16 Ucluelet | Zoning Amendment Application: Planning Framework Report

Vacation Rental (VR-1)

"This zone provides for low density, single residential dwelling developments and also for two principal dwellings on certain corner lots within the R1 and R1a zone."

Public Institutional (P-1)

"This zone provides agriculture and rural uses on larger lots without urban services."

Table 3: Adjacent Zoning & Land Use Densities

Zoning Districts	Permitted Land Uses	Dwellin g Units	Minimum Parcel Size & Dimensions	Maximu m Density (units/ha)
Single Family Residential (R-1)	Single Family Dwelling Bed and Breakfast Home Occupation Secondary Suite	1 SF / Lot	650sq.m. 18m Frontage 0.35 FAR 35% Coverage	n/a
Vacation Rental (VR-1)	Single Family Dwelling Vacation Rental Home Occupation Secondary Suite	1 SF / Lot	650sq.m. 18m Frontage 0.50 FAR 45% Coverage	n/a
Public Institutional (P-1)	School Public Administration & Utility Public Assembly Community Care Facility Outdoor Recreation Park		60% Coverage 1.0 FAR	n/a

10

Lot 16 Ucluelet | Zoning Amendment Application: Planning Framework Report

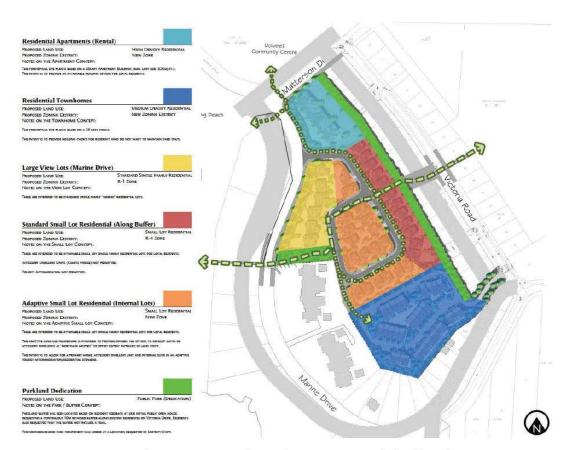


Figure 4 - Refer to Drawing S1 - Land Use and Zoning Districts attached to this application

PROPOSED LAND USES 5.0

5.1 RESIDENTIAL APARTMENTS (NEW ZONE)

The intent is to provide an attainable housing option for local residents. The conceptual site plan is based on a 48unit Apartment Building (maximum unit size 77sq.m. / 825sq.ft.). The following draft zoning template is based on existing District regulations.

PERMITTED USES TO INCLUDE: 5.1.1

Principal Land Uses	Secondary	
Multiple Family Residential (principal)	Home Occupation	

11

5.1.2 LOT REGULATIONS:

Principle Use	Minimum Lot	Minimum Lot	Minimum Lot
	Size	Frontage	Depth
Multiple Family Residential	1,000sq.m.	18m	n/a

5.1.3 DENSITY:

Principle Use	Maximum	Maximum Floor	Maximum Lot
	Density	Area Ratio	Coverage
Multiple Family Residential	90 units/hectare	1.0	50%

5.1.4 MAXIMUM SIZE:

Building / Unit Type	Gross floor Area
Principal Buildings & Structures	n/a
Accessory Buildings & Structures	70sq.m.
Dwelling Unit	77sq.m.

5.1.5 MAXIMUM HEIGHT:

Building Type	Maximum Height
Multiple Family Residential	15.0m.
Accessory Buildings & Structures	5.5m.

5.1.6 MINIMUM BUILDING SETBACKS:

Building Type	Front Yard	Rear Yard	Side Yard Interior	Side Yard Exterior
Multiple Family Residential (a)	10.0m.	6.0m.	6.0m.	8.0m.

- a. In addition, all buildings and structures will be setback a minimum of 10m from a property line adjacent to Marine Drive.
- b. In addition, accessory buildings and structures must be located:
 - i.) to the rear of the front face of the principal building, and;
 - ii.) at least 3 m (10 ft) from the principal building(s).

5.2 RESIDENTIAL TOWNHOMES (NEW ZONE)

The intent is to provide housing choice for residents who do not want to maintain yard space. The conceptual site plan is based on a 38 unit strata.

The following draft zoning template is based on existing District regulations.

12

macdonald gray

5.2.1 PERMITTED USES TO INCLUDE:

Principal Land Uses	Secondary
Multiple Family Residential (principal)	Home Occupation

5.2.2 LOT REGULATIONS:

Principle Use	Minimum Lot	Minimum Lot	Minimum Lot
	Size	Frontage	Depth
Multiple Family Residential	1,000sq.m.	18m.	n/a

5.2.3 **DENSITY:**

Principle Use	Maximum	Maximum Floor	Maximum Lot
	Density	Area Ratio	Coverage
Multiple Family Residential	90 units/hectare	0.4	35%

5.2.4 MAXIMUM SIZE:

Building Type	Gross floor Area	
Principal Buildings & Structures	n/a	
Accessory Buildings & Structures	70sq.m.	

5.2.5 MAXIMUM HEIGHT:

Building Type	Maximum Height	
Multiple Family Residential	11.0m.	
Accessory Buildings & Structures	5.5m.	

5.2.6 MINIMUM BUILDING SETBACKS:

Building Type	Front Yard	Rear Yard	Side Yard Interior	Side Yard Exterior
Multiple Family Residential (a)	10.0m.	10.0m.	10.0m.	10.0m.

- a. In addition, accessory buildings and structures must be located:
 - i.) to the rear of the front face of the principal building, and;
 - ii.) at least 3 m (10 ft) from the principal building(s).

5.3 ADAPTIVE SMALL LOT RESIDENTIAL (NEW ZONE)

These are intended to be attainable small lot single family residential lots for local residents.

The adaptive land use framework is intended to provide owners the option to develop suites or

13

accessory dwellings as 'mortgage helpers' to offset recent increases in land costs.

The intent is to allow for a primary home, accessory dwelling unit and internal suite in an adaptive tourist accommodation/residential scenario.

Individual lot layout concepts are provided for discussion purposes to illustrate how the uses could be accommodated on a lot.

The following draft zoning template is based on existing District regulations.

5.3.1 PERMITTED USES TO INCLUDE:

Principal Land Uses	Secondary
Single Family Dwelling (principal)	Home Occupation
	Secondary Suite (a)
	Accessory Dwelling Unit
	Commercial Tourist Accommodation (b)

- a. Secondary suites are only permitted within a primary single family dwelling;
- b. Commercial Tourist Accommodation is only permitted:
 - i.) in a secondary suites contained within the principle single family dwelling, and;
 - ii.) within an accessory dwelling unit.

5.3.2 LOT REGULATIONS:

Principle Use	Minimum Lot	Minimum Lot	Minimum Lot
	Size	Frontage	Depth
Single Family Dwelling	360sq.m.	10m.	n/a

5.3.3 DENSITY:

Principle Use	Maximum	Maximum Floor	Maximum Lot
	Density	Area Ratio	Coverage
Single Family Dwelling	1 per lot	0.5	45%

5.3.4 MAXIMUM SIZE:

Building Type	Gross floor Area	
Principal Buildings & Structures		
Accessory Buildings & Structures	90sq.m.	

5.3.5 MAXIMUM HEIGHT:

Building Type	Maximum Height 10.0m.	
Single Family Dwelling		
Accessory Buildings & Structures	8.5m.	

14

macdonald gray

5.3.6 MINIMUM SETBACKS:

Building Type	Front Yard	Rear Yard	Side Yard Interior	Side Yard Exterior
Single Family Dwelling	4.5m.	6.0m.	1.5m.	2.5m.
Accessory (a)	7.5m.	1.5m.	3.0m.	2.5m.

- a. In addition, accessory buildings and structures must be located:
 - i.) to the rear of the front face of the principal building, and;
 - ii.) at least 3 m (10 ft) from the principal building(s).

6.0 REGULATORY STATUS

6.1 DISTRICT OF UCLUELET OFFICIAL COMMUNITY PLAN (OCP)

It should be noted that 2018 Official Community Plan Consultation is currently underway which may result in changes to the current land use designations and policy context. An underlay of OCP Future Land Use Designations is included in an Excerpt from District of Ucluelet OCP Schedule 'A' Map, attached as Appendix 'E'.

The proposed land use for the lands is Comprehensive Development.

6.1.1 RELATED OCP COMPREHENSIVE DEVELOPMENT POLICIES:

1. Public access to the water in all CD areas is supported, encouraged and intended to be secured including through agreement and dedication;

Not Applicable.

2. District Lots 281 and 282 are designated as Comprehensive Development. Although the existing CD zoning permits a range of mixed-use including resorts, and multi-family units, the lands contained within these two District Lots have primarily been developed as low density residential; these lots may be redesignated and rezoned in the future to reflect the variety of uses established without further amendment of this OCP;

The lands are included in District Lot 281. This policy permits a zoning amendment (rezoning) to any of the CD-2 uses without a concurrent OCP amendment process.

 The area on Seaplane Base Road, surrounding the Recreation Hall, is designated for Comprehensive Development and identified as a potential Industrial swing area. If additional industrial lands are required, only those uses that need water access will be considered for this area;

Not applicable.

4. The area on Minoto Road north of Peninsula Road is designated for Comprehensive Development. This area is envisioned primarily as a residential community with significant tree retention. The shoreline is recognized as having important ecosystem values. A greenbelt should be maintained along the shoreline;

Not applicable.

5. In order to support the viability of future resort type developments within the Comprehensive Development and Tourist Commercial designations, Hyphocus Island and Francis Island are targeted instead for Residential development. This reflects the desired future use as primarily clustered residential communities with substantial tree retention and significant public open space. These areas are not intended for private marina or significant commercial, tourist commercial or resort development, though Council may consider redesignation on advancement of a comprehensive plan that

16

macdonald gray

retains more land and provides more community amenities;

Not applicable.

6. Acknowledge the private ownership of Francis Island by permitting up to one single family residential dwelling, without secondary suite, B&B, vacation rental or tourist commercial uses; Encourage and explore means of preservation, and maximum tree retention, with limited public access, including as an amenity for more intensive development of adjacent lands;

Not applicable.

7. For areas of land higher than 20 to 30 metres above sea level, development, park dedication and public/open space should be coordinated with the District's Emergency Plan when considering the potential for public vistas, integrated with the multi-use pathway, Wild Pacific Trail and road network, as well as muster areas within a close walk of development areas;

The owners will work with District Staff to establish emergency procedures as required. Tsunami preparedness and emergency routes have been considered in the current land use concept.

8. The number of District-owned and operated sewer pump stations should be minimized, and:

To be considered in detailed servicing analysis at the rezoning stage.

9. Non-potable water should be used, where practical, for golf course and park irrigation.

Not applicable

6.2 DEVELOPMENT PERMIT AREAS (DPA)

The following District of Ucluelet DPA is applicable to the lands:

6.2.1 LOT 281 (DPA #5);

This DPA is applicable to areas of the lands as identified on the **Excerpt from District of Ucluelet OCP**, **Schedule 'C' – Map**, **attached as Appendix 'F'**. The DPA is established for the purposes of:

- Protection of the natural environment, its ecosystems and biological diversity;
- Protection of development from hazardous conditions; and,
- Establishment of objectives for the form and character of development in the resort region.

This development proposal has paid careful consideration to the existing DPA guidelines in the

17

macdonald gray

development of the conceptual site layout, proposed land uses and proof of concept plans. More detailed plans and drawings will be provided during the subsequent development permit application process for each phase of future development.

7.0 TITLE - CHARGES, LIENS AND INTERESTS

7.1 RIGHT OF WAYS:

EV149363 – District of Ucluelet. For the purpose of a footpath and conveying and draining runoff water. The location of the SRW has not been located on the base plans and will need to be determined by the project land surveyor.

FB239228 - BC Hydro and Power Authority.

FB239229 - Telus Communications Inc.

7.2 COVENANTS:

None.

8.0 OPPORTUNITIES

8.1 OCP LAND USE DESIGNATIONS AND SUPPORTING POLICIES

The lands are included in the District Lot 281 comprehensive development policy context. Policy language permits a zoning amendment (rezoning) to any of the CD-2 uses without a concurrent OCP amendment process.

Residential multi-family policies encourage the development of multi-family residential units along Matterson Road and within approximately a 5minute walk of the Village Square, which is the case for the lands. Existing multi use pathways along Marine Drive (parallels the Wild Pacific Trail) and Matterson Road (portion of the Coast to Coast Connection route) provide strong support for this approach.

Residential single-family policies acknowledge the role of single-family housing and encourage intensification with smaller lot sizes, accessory dwelling units and bare land strata developments.

A range of land use configurations is possible based on the OCP language.

8.2 EXISTING LANDSCAPE

The lands contain many native plant and tree species within a unique bluff landscape that lend themselves well to a resort or residential neighbourhood configuration. With thoughtful site design these features should be identified and incorporated into the development. The

18

macdonald gray

resulting optics would then be incorporated in later marketing efforts.

9.0 CONSTRAINTS

9.1 CURRENT ZONING INCONSISTENCIES

The current comprehensive development zoning is problematic. Based solely on the specific language of the Zoning Bylaw, there is little or no base density for permitted land uses without the application of density bonus(ing). Density bonusing is only possible through the provision of highly prescriptive contributions. These amenities are held over form the original development master plan proposal and are out of scale with remaining potential.

Tenure and stay restrictions associated with the current 'Resort Condo' land use are outdated approaches to resort development. Modern planning has taken a more adaptive approach permitting both permanent residential and tourist accommodation within resort developments to offset both the ebb and flow of the tourism economy and the need for rental housing for permanent residents.

9.2 LOT 281 DPA #5 - CONSIDERATIONS

Landscape and environmental preservation are key components of the DP guidelines. All development proposals will require careful consideration and design responses that seek to protect existing sensitive ecosystems, significant trees and shrubs. All Sitka Spruce must be preserved as well as any tree with a diameter at breast height (DBH) over 30centimetres.

Environmentally significant areas, including watercourses and significant stands of trees, have not been ground-truthed by the project biologist. The location of these features will need to be incorporated into future site planning and subdivision layout where feasible and as required by law during subsequent permitting processes.

The lands have been identified as having a potential risk of flooding during a tsunami event. Additional measures may be required to protect the development from flooding and tsunami hazards.

10.0 PUBLIC MEETING / REVISED LAND USE CONCEPT

10.1 PUBLIC MEETING SUMMARY

A pre-application Public Open House was conducted on December 7, 2018 from 5:00PM to 7:00PM at the Ucluelet Community Centre. The Community Centre is directly across from the lands on Matterson Drive.

A newspaper ad was placed two concurrent weeks prior to the meeting and letter invitations were individually delivered to every neighbouring property owner or resident within 50 metres

19

macdonald gray

of the subject property.

(29) neighbours signed in for the meeting and (13) comment sheets were completed at the meeting. Please find-supporting documentation attached as Appendix 'J' for your reference and records.

Many of the comments mentioned the desire to see a 10 - 15m buffer strip along existing residences that was a proposed as a component of a previous development proposal. It was suggested that the buffer consist of retained vegetation with no trail access and to provide an ecological corridor.

A proposed single vehicle access point to Victoria Drive was also identified by neighbours as a concern. It is perceived that Victoria Drive cannot handle the additional traffic volume. Additional connections through to Matterson Drive and Marine Drive were suggested.

There was a strong preference for a primarily residential development.

The inclusion of Accessory Dwelling Units (Carriage Home, Coach House) was a concern for 1/3 of the neighbours who commented, who were primarily focused on potential traffic increases and infrastructure demand.

The proposed density of the neighbourhood was a concern to 1/4 of the neighbours who commented, who were primarily focused on potential traffic increases and infrastructure demand.

REVISED LAND USE CONCEPT - PUBLIC MEETING COMMENTS 10.2

In response to comments and concerns raised by neighbouring residents, we have made the following revisions to the land use concept:

10.2.1 10M. BUFFER REQUEST

A 10m retained buffer is proposed along the entire length of the property adjacent to existing residential lots along Victoria Road.

The buffer will be dedicated as parkland to the District where it is adjacent to the proposed multi-unit apartment site and proposed single family small lot residential lots. This represents 6% of the area of the lands which is in excess of the 5% parkland dedication that will be required through future subdivision of individual lots.

The 10m buffer will be retained within a Restrictive Covenant on title where it is adjacent to the proposed townhome site.

A 10m building setback is proposed along the property line adjacent to The Ridge multi-unit development and single family lots that front onto Marine Drive to retain additional separation between dwelling units.

In addition, all buildings and structures on the proposed apartment site will be setback a minimum of 10m from a property line adjacent to Marine Drive to set the building back from 20

Lot 16 Ucluelet | Zoning Amendment Application: Planning Framework Report

the roadway.

10.2.2 VEHICLE ACCESS CONCERNS

Vehicle access to the apartment site will be from Matterson Drive connecting through to the proposed new internal roadway loop.

An internal roadway loop is proposed with access from Marine Drive. With the exception of (3) single family lots along Marine drive, all other single family lots will be accessed from the new internal roadway loop.

Access to the townhome site will be from the existing road stub at the southeast corner of the property close to the intersection of Marine Drive and Victoria Road.

Only the townhome site will access Victoria Drive, which will free up the (3) remaining road stubs for District initiatives (trails, staff housing, affordable housing, etc.).

10.2.3 SMALL LOT SINGLE FAMILY LOTS

Small lot land uses have been divided into two distinct conditions.

To address privacy and density concerns, small lots adjacent to the proposed 10m buffer along existing residential lots along Victoria Road will be developed under the current R-4 Zoning District:

- R-4 Zoning does not allow Accessory Dwelling Units (ADU) or commercial tourist accommodation;
- The resulting lots are intended for a purely residential land use;
- Building heights are restricted to 8.5m;
- The rear yard building setback is 6.0m. When added to the proposed 10m buffer, the total distance between a small lot home and the rear property line of homes on Victoria drive will be 16m (52.5ft).

Internal small lots will be developed under a new 'adaptive' zone that will permit an adaptive residential and tourist accommodation scenario.

10.3 REVISED LAND USE CONCEPT - DISTRICT STAFF COMMENTS

The following is a summary of Staff Requested Application revisions and responses provided in this application update.

10.3.1 REQUEST FOR A COMMUNITY AMENITY CONTRIBUTION

The following items are placeholders for potential amenity contributions as proposed by the property owners subject to further negotiation with the District Council.

If additional contributions are requested by the District for off-site engineering 'amenity' works, then the items below will need to be reconsidered and balanced with the financial viability of the overall development.

21

macdonald gray

- 1) Additional parkland dedication to the District is proposed. See further descriptions below. Total parkland dedication is equal to 9.5% of the property. We are proposing a parkland amenity dedication of 0.23ha. (4.5% of Parent Parcel) beyond the 5% dedication of 0.26ha. required at the time of subdivision. the land value of this dedication based on the area divided by the assessed property value (2019) is approximately \$28,215.00;
- 2) A financial contribution to the District is proposed. Beyond the significant land dedication for parks and trails, a financial contribution of \$1,000.00 / per door/unit is proposed. This would equal \$112,000.00 based on proposed density of 112 primary dwelling units (suites are not included);
- 3) We are also proposing the provision of one small lot residential lot to the District intended to provide affordable or District Staff housing. The proposed financial contribution (noted above) could also be directed toward other affordable housing initiatives within the District. Funds could be set aside for a DCC Waiver program for eligible developments. The value of this lot is estimated at approximately \$90,000.00 100,000.00 by the property owner.

10.3.2 REQUEST FOR EXPANDED PARKLAND DEDICATION

The precise location of parkland is subject to a future Subdivision Application process. The Provincial Approving Officer will make the final decision at that time.

- The Proof of Concept has been updated to include the proposed 10m. Buffer between the site and properties and existing lots on Victoria Drive as parkland dedication;
- 2) A neighbourhood park has been included in the Proof of Concept at a location preferred by District Staff.

10.3.3 REQUEST FOR A 10M. CONTINUOUS RETAINED VEGETATION STRIP ALONG MARINE DRIVE

The zoning template setback is currently proposed at 10m. along Marine Drive.

- 1) Vegetation with the exception of potential hazard trees, noxious and invasive plants shall be retained within the 10m. buffer. No driveway access shall be permitted to Marine Drive.
- 2) Further restricting driveway access to Marine Drive will retain the integrity of this corridor as a greenway street and maintain the natural setting of the existing roadside trail experience.

10.3.4 REQUEST FOR FORM & CHARACTER GUIDELINES

A Development Permit template for Form & Character has been prepared through the 2018 OCP Review. General Guidelines applying to all Form and Character Development Permit Areas and Development Permit Area IV (Multi family, Commercial and Mixed Use Development are both applied to the site. Guidelines will inform future development proposals and assist architectural professionals during the design process.

1) Note that the 39ft' height allowance noted in F.IV.5 is not aligned with the proposed development (this type of specific regulatory item should be located within the applicable Zoning District).

22

macdonald gray

10.3.5 REQUEST FOR CHANGES TO THE RESIDENTIAL APARTMENTS ZONING TEMPLATE

The 'Single Family Use' has been removed from the proposed 'Residential Apartments' Zoning District.

Request to Limit building height to 3-storey maximum.

- 1) We would like to keep the stepped 3 to 4 storey concept;
- 2) Restricting the apartment building height to 3 stories would require a different apartment layout and probably some under building / underground parking which would add significant cost to site development resulting in reduced unit affordability. Each underground parking stall would add approximately \$40,000.00 per unit.

Limit the size of units to encourage affordability.

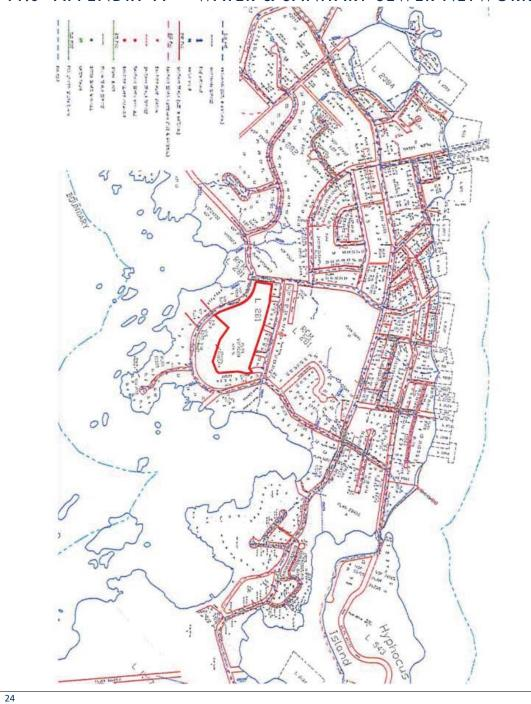
- 1) Unit size will be limited to a maximum of 77sq.m. (825sq.ft.);
- 2) This simply locks in the intended stacked residential land use. Restricting the unit size will hold the cost of individual units to a more attainable purchase or rental price.

10.3.6 REQUEST FOR CHANGES TO THE RESIDENTIAL TOWNHOMES ZONING TEMPLATE

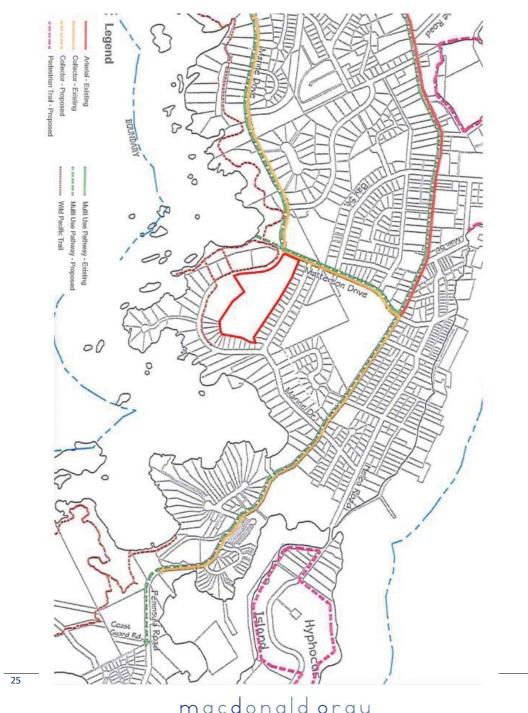
The 'Single Family Use' has been removed from the proposed 'Residential Townhomes' Zoning District. This will effectively preserve the parcel as a townhome site.

23

11.0 APPENDIX 'A' - WATER & SANITARY SEWER NETWORK



12.0 APPENDIX 'B' - TRANSPORTATION NETWORK



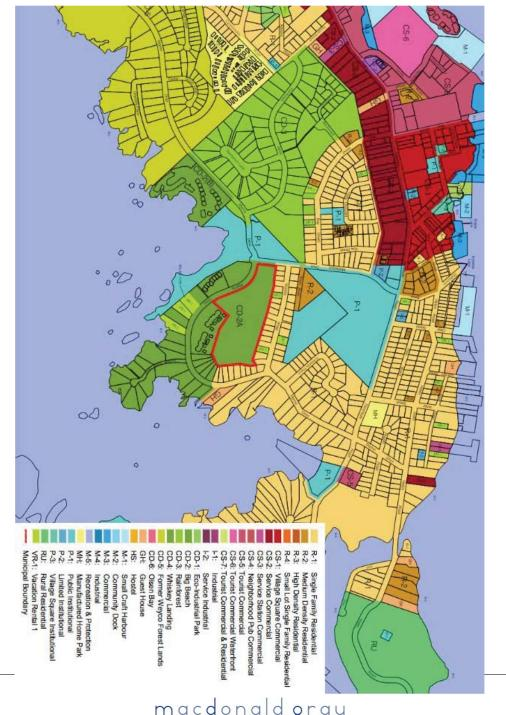
13.0 APPENDIX 'C' - COAST TO COAST CONNECTION





26

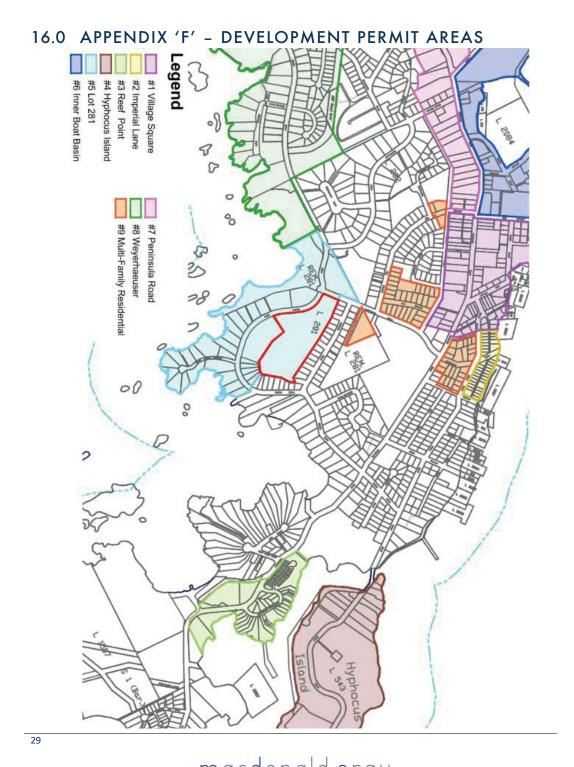
14.0 APPENDIX 'D' - ZONING MAP



Zoning Amendment: Lot 16 Marine Drive Bruce Greig, Manager of Community ...

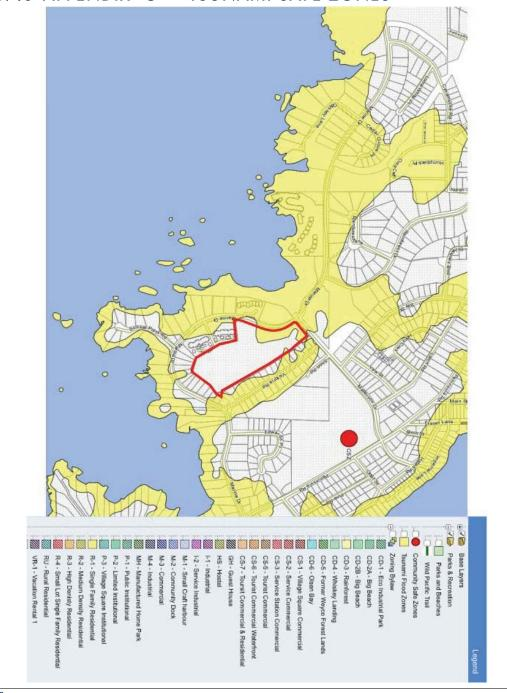
27

15.0 APPENDIX 'E' - OCP LAND USE DESIGNATIONS Legend 28



Macdonald gray
Zoning Amendment: Lot 16 Marine Drive Bruce Greig, Manager of Community ...

17.0 APPENDIX 'G' - TSUNAMI SAFE ZONES



30

18.0 APPENDIX 'H' - PARKS



31

19.0 APPENDIX 'I' - GOOGLE AIRPHOTO



32

Lot 16 Ucluelet | Zoning Amendment Application: Planning Framework Report

20.0 APPENDIX 'J' - SUMMARY - PUBLIC OPEN HOUSE

33

21.0 APPENDIX 'K' - SERVICING REPORT

34

22.0 APPENDIX 'L' - GEOTECHNICAL REPORT

35

Page 120 of 189 2021-02-01, 11:14:23

TITLE SEARCH PRINT

File Reference: Requestor: John Towgood

Declared Value \$456100

CURRENT INFORMATION ONLY - NO CANCELLED INFORMATION SHOWN

Land Title District VICTORIA Land Title Office VICTORIA

Title Number CA3571129 From Title Number FB239237

Application Received 2014-01-30

Application Entered 2014-02-11

Registered Owner in Fee Simple

Registered Owner/Mailing Address: 0985470 B.C. LTD., INC.NO. BC0985470

2240 JEFFS ROAD NANAIMO, BC V9S 5P7

Taxation Authority Port Alberni Assessment Area

Ucluelet, District of

Description of Land

Parcel Identifier: 025-812-823

Legal Description:

LOT 16 DISTRICT LOT 281 CLAYOQUOT DISTRICT PLAN VIP76214 EXCEPT PART

IN PLANS VIP80735, VIP83067 AND VIP86140

Legal Notations

HERETO IS ANNEXED EASEMENT FB44418 OVER LOT 1, PLAN VIP83067

Charges, Liens and Interests

Nature: STATUTORY RIGHT OF WAY

Registration Number: EV149363
Registration Date and Time: 2003-12-08 10:13
Registered Owner: DISTRICT OF UCLUELET

Remarks: INTER ALIA

Nature: STATUTORY RIGHT OF WAY

Registration Number: FB239228

Registration Date and Time: 2008-12-30 13:37

Registered Owner: BRITISH COLUMBIA HYDRO AND POWER AUTHORITY

Remarks: INTER ALIA

__Title Number: CA3571129 ______TITLE SEARCH PRINT Page 1 of 2

TITLE SEARCH PRINT 2021-02-01, 11:14:23

File Reference: Requestor: John Towgood Declared Value \$456100

Nature: STATUTORY RIGHT OF WAY

Registration Number: FB239229

Registration Date and Time: 2008-12-30 13:37

Registered Owner: TELUS COMMUNICATIONS INC. INCORPORATION NO. A55547

Remarks: INTER ALIA

Duplicate Indefeasible TitleNONE OUTSTANDING

Transfers NONE

Pending Applications NONE

Title Number: CA3571129 TITLE SEARCH PRINT
Zoning Amendment: Lot 16 Marine Drive Bruce Greig, Manager of Community ...

Appendix D

Background on CD-2A Zoning:

In the early part of 2003, Lot 16 was created as part of a development application called the "Big Beach Estates". Lot 16 is a 12.7-acre property centrally located within walking distance to the schools, the Ucluelet Community Center, Big Beach Park, and the Village Square. The property does not currently contain any buildings or key environmental features except a forested area around the perimeter of the property.

The subject property's current zoning was enacted with the adoption of *Zoning Amendment Bylaw No. 1045, 2006*. The preamble to the CD-2A zone gives a 2014 update on the status of Lot 16 as follows:

Lot 16 was the large lot created north of Marine Drive, labeled "Big Beach Estates". It remains only partially subdivided and developed:

- Lot A, Plan VIP80735 created a lot for two buildings, The Ridge, which was stratified into 24 units per Strata Plan VIS6275.
- Plan VIP86140 created 5 single family dwelling lots.
- PID 025-812-823 Lot 16, Plan VIP76214 except that part in Plan VIP80735, VIP83067 and VIP86140 ("Remainder Lot 16") will support additional subdivision and development according to this zone, noting the Big Beach Estates Master Plan may require further consideration following requested alteration of uses and densities in rezoning subsequent to the preparation of that plan. Amenities are outstanding in this area and are preferred to be accessed off Matterson Drive to create synergy with the Community Centre.
- The maximum density for Multiple Family Residential use has been reached, through the 18 dwelling units in The Primera and 12 dwelling units in The Ridge
- With 12 Resort Condo units developed at The Ridge, up to 76 Resort Condo units may be provided on Remainder Lot 16, in addition to other uses noted below.

The following site plan was included with the text above:



Figure 2 – Big Beach Site Plan

1

Although the text above seems to precisely define the principle uses, their densities and the locations of those uses, there is ambiguity in the zoning. Note the following specific use descriptions:

- The maximum density for Multiple Family Residential use has been reached, through the 18 dwelling units in The Primera and 12 dwelling units in The Ridge
- With 12 Resort Condo units developed at The Ridge, up to 76 Resort Condo units may be provided on Remainder Lot 16, in addition to other uses noted below.

With the Densities further described in section CD-2A.3.1 as follows:

CD-2A.3.1 Maximum Number:

- (2) Multiple Family Residential:
 - (a) 18 dwelling units on Strata Plan VIS5917 (The Primera)
 - (b) 12 dwelling units on Strata Plan VIS6275 (The Ridge)
- (3) Resort Condo:
 - (a) 12 dwelling units on Strata Plan VIS6275 (The Ridge)
 - (b) 76 dwelling units on Remainder Lot 16

No mechanism was put in place to define which 12 units at The Ridge would be *Multiple Family Residential* and which 12 would be *Resort Condo*. There is nothing preventing owners of units at The Ridge to all use the units as *Resort Condo* (as appears to largely be the case). Therefore, it is unclear whether the use of all 24 units at The Ridge for *Resort Condo* uses changes the balance of what could have been permitted on Lot 16 (under the current zoning, and assuming the density bonusing framework is followed – more on that below).

It should be noted that in the "Big Beach Estates" development plan above (**Figure 2**), a 20m green space buffer is indicated between the existing residential neighborhoods fronting Victoria Drive and Marine Drive. However, this 20m buffer requirement did not make it into the rezoning regulations that were created as part of this development, nor were any restrictive covenants put in place to this effect. The following setback clause was put in place:

"CD-2A.6.1.5 (iii) In addition, 7.5 m minimum yard setback applies to all lot lines abutting a single family dwelling lot or multiple family residential lot or lot with a principal residential use."

Yet, to further confuse matters, in the description of the CD-2 zone it lists the contributions that were to be part of the density bonusing framework, including #3; "10m vegetation buffer abutting all existing residential lots in abutting Zones in order to provide a buffer between existing homes and development in this zone."

The other outstanding amenity contribution on which the density bonusing was predicated (which would permit 76 resort condos on Lot 16) is #2; "new swimming pool and fitness facility, which will be privately owned and maintained." Again, no covenant was placed on the title of Lot 16 to secure or further define this commitment for a public amenity - which in theory was to be provided as part of the development when it was conceived in the early 2000's.

Given the ambiguity of the above, it is not surprising that Lot 16 has not been developed prior to this point. The current application process should perhaps best be viewed as a fresh start to determine the appropriate land uses, densities and public amenities to be realized through the development of this portion of Ucluelet at this point in time.

2



Excerpts from the March 23, 2021 Regular Meeting Minutes

9. LEGISLATION

9.1 Zoning Amendment: Lot 16 Marine Drive Bruce Greig, Manager of Community Planning

Mr. Greig presented this report. He explained Lot 16's current zoning, the proposed zoning amendment bylaw and associated Section 219 Covenant. The proposed zoning amendment would allow for the development of:

- a 48 unit rental apartment building on the corner of Matterson Drive and Marine Drive;
- 6 R-1 Single Family lots on Marine Drive;
- 30 small Single Family residential lots; and
- 28 townhouse Multi-Family Residential units.

Mr. Greig addressed the recommended conditions to be satisfied as the property is subdivided and developed, which would be enforced through a Section 219 Covenant. He noted that one of those conditions is the connection of the Developer's new internal road to Victoria Drive. This road is not shown on the Developer's drawings.

Mr. Greig noted that water and sewer upgrades would be required for this development. He outlined those upgrades and how the District's Development Cost Charge program relates.

Mr. Greig outlined the community amenities that the Developer is offering. He explained that the proposed rental apartment building could be considered a community amenity given local demand. Mr. Greig also noted the recommendation that the proposed apartment building be subject to a housing agreement intended to limit its use to long-term rental. He also noted the park dedication offered by the Developer, a small residential lot provided by the Developer to the District of Ucluelet, and a \$1,000.00 financial contribution to the District by the developer per unit, times 112 units for a total cash contribution of \$112,000.

Mr. Greig outlined the proposed zoning areas in detail.

Nigel Gray, the applicant's agent, outlined the developers request that the bylaw be amended to:

- increase the maximum height of the apartment building to 16 meters; and
- 2. allow Bed and Breakfast use in the R-6 zone (the small residential lots) proposed for this development.

Mr. Gray summarized the input received at a public information session held by the Developer in December of 2018.

Council discussed the importance of introducing various housing options to the market and noted that this development would support that goal.

Council discussed the amendment related to the height of the rental apartment building. Concerns regarding granting the height-related amendment before Council has the opportunity to review architectural plans for the rental apartment building were raised.

Council also noted the water and sewer upgrades required for this development.

In response to questions about the need for fire equipment related to the construction of a four-story apartment building, Chief Geddes, noted that the District might wish to consider purchasing an aerial apparatus fire truck (ladder truck) if the building is constructed.

Council debated the amendment related to allowing short-term rentals (Bed and Breakfast use) in the R-6 Zone.

2021.2102.REGULAR

It was moved by Councillor Hoar and seconded by Councillor McEwen

THAT Council, with regard to the proposed development of Lot 16 District Lot 281 Clayoquot District Plan VIP76214 Except part in plans VIP80735, VIP83067 and VIP86140 ("**Lot 16**") introduce and give first reading to District of Ucluelet Zoning Amendment Bylaw No. 1284, 2020.

CARRIED.

2021.2103.REGULAR

It was moved by Councillor Hoar and seconded by Councillor McEwen

THAT Council amend District of Ucluelet Zoning Amendment Bylaw No. 1284, 2020, by inserting under text amendment C the following into the new text for the site specific Other Regulations under R-3.8.1(1):

"c.) the maximum height is 16m (52 ft);"

CARRIED.

2021.2104.REGULAR

It was moved by Councillor Hoar and seconded by Councillor McEwen

THAT Council further amend District of Ucluelet Zoning Amendment Bylaw No. 1284, 2020, by inserting under text amendment C the following into the new text for the site specific Other Regulations under R-3.8.1(1):

"c.) the maximum height is 16m (52 ft);" and,

Unless first approved by the District Council upon submission of detailed architectural plans.

Council noted that the first three adopted resolutions moved by Councillor Hoar referenced "...Zoning Amendment Bylaw No. 1284, 2020" when the subject bylaw is actually named "...Zoning Amendment Bylaw No. 1284, 2021."

2021.2105.REGULAR

It was moved by Councillor Hoar and seconded by Councillor McEwen

THAT Council, with regard to the proposed development of Lot 16 District Lot 281 Clayoquot District Plan VIP76214 Except part in plans VIP80735, VIP83067 and VIP86140 ("**Lot 16**") introduce and give first reading to District of Ucluelet Zoning Amendment Bylaw No. 1284, 2021.

CARRIED.

2021.2106.REGULAR

It was moved by Councillor Hoar and seconded by Councillor McEwen

THAT Council amend District of Ucluelet Zoning Amendment Bylaw No. 1284, 2021, by inserting under text amendment C the following into the new text for the site specific Other Regulations under R-3.8.1(1):

"c.) the maximum height is 16m (52 ft);"

CARRIED.

2021.2107.REGULAR

It was moved by Councillor Hoar and seconded by Councillor McEwen

THAT Council give second reading to District of Ucluelet Zoning Amendment Bylaw No. 1284, 2021, as amended.

CARRIED.

2021.2108.REGULAR

It was moved by Councillor Hoar and seconded by Councillor Kemps

THAT Council direct Staff to give notice of public hearing for the District of Ucluelet Zoning Amendment Bylaw No. 1284, 2021.

CARRIED.

2021.2109.REGULAR

It was moved by Councillor Hoar and seconded by Councillor McEwen

THAT Council Indicate to the applicant and the public that adoption of District of Ucluelet Zoning Amendment Bylaw No. 1284, 2021, would be subject to registration of a Section 219 restrictive covenant on the title of the subject property to ensure, as a matter of public interest, that the

following conditions and offers be satisfied as the property is subdivided and developed:

- a. construction and development of the rental apartment building on proposed Lot 'A' (the "Apartment site") be in the first phase of the development;
- b. dedication of a 10m wide park greenbelt along the eastern (Victoria Drive side) boundary of the property, as proposed;
- c. dedication of a park area of approximately 1,300m2 on the western (Marine Drive) side of the property, as proposed;
- d. registration of a greenspace covenant on a 10m wide strip along the Marine Drive frontage of the subject property to retain vegetation and preclude driveway access along this road corridor, as proposed; e. extension of the proposed new road to connect to Victoria Drive in
- the general location as shown in Figure 7 of the staff report; f. vehicle access to the proposed Lot 'B' ("Townhouse site") be from the new internal road only;
- g. the proposed amenity contributions of \$1,000 per multi-family unit or single-family lot be payable prior to approval of a subdivision plan creating the corresponding development parcels;
- h. the proposed transfer of ownership of one small serviced residential lot to the District at the time of subdivision approval;
- i. registration of the Housing Agreement on the title of proposed Lot 'A' (the "Apartment site") at the time of subdivision approval to ensure that the apartments are rental tenure only and will not be subject to strata conversion; and
- j. despite the zoning of proposed Lot 'A', the maximum building height be limited to 11m (3 storeys) unless first approved by the District Council upon submission of detailed architectural plans. CARRIED.

It was clarified by Council and Councillor Hoar that when the following motion was adopted:

"THAT Council amend the draft Bylaw No. 1284, 2021, by adding the following restrictive covenant:

j.) despite the zoning of proposed Lot 'A', the maximum building height be limited to 11m (3 storeys) unless first approved by the District Council upon submission of detailed architectural plans."

Council intended to add the following term to a 219 Restrictive Covenant registered against the title of Lot 16 rather than to amend Bylaw No. 1284, 2021 further:

"j.) despite the zoning of proposed Lot 'A', the maximum building height be limited to 11m (3 storeys) unless first approved by the District Council upon submission of detailed architectural plans." 2021.2110.REGULAR It was moved by Mayor Noël and seconded by Councillor McEwen

THAT Council amend the draft Bylaw No. 1284, 2021, by inserting (under text amendment B) Bed and Breakfast into the list of permitted secondary uses in the new R-6 zone under R-6.1.(2) specific to the area of Lot 16 Marine Drive as shown in Appendix B to the staff report of March 23, 2021.

DEFEATED.

2021.2111.REGULAR It was moved by Mayor Noël and seconded by Councillor McEwen

THAT Council take a five minute break.

CARRIED.



macdonald gray

December 12, 2018

John Towgood, Planner 1 District of Ucluelet 200 Main Street, Ucluelet, BC VON 3A0

Attention: John Towgood

Dear John:

Re: Lot 16 Public Open House December 7, 2018

Meeting Date / Time: December 7, 2018 5:00PM – 7:00PM

Location: Ucluelet Community Centre

500 Matterson Drive

In Attendance: <u>Project Team</u> Nigel Gray, MacDonald Gray Consultants

Cara MacDonald, MacDonald Gray Consultants

<u>District Staff</u> Mark Boysen, Chief Administrative officer

Bruce Grieg, Manager of Community Planning

John Towgood, Planner 1

Neighbours Refer to meeting sign in sheet enclosed.

Meeting Summary

A newspaper ad was placed two concurrent weeks prior to the meeting and letter invitations were individually delivered to every neighbouring property owner or resident within 50 metres of the subject property.

(29) neighbours signed in for the meeting and (13) comment sheets were completed at the meeting. Please find-supporting documentation attached for your reference and records.

Many of the comments mentioned the desire to see a 10 - 15m buffer strip along existing residences that was a proposed as a component of a previous development proposal. It was suggested that the buffer consist of retained vegetation with no trail access to provide an ecological corridor.

The single vehicle access point to Victoria Drive was also identified by neighbours as a concern. It is perceived that Victoria Drive cannot handle the additional traffic volume. Additional connections through to Matterson Drive and Marine Drive were suggested.

There was a strong preference for a primarily residential development.

814 SHOREWOOD DRIVE, PARKSVILLE, BC V9P 1S1 CANADA TEL. (250)248-3089 EMAIL. macdgray@telus.net www.macdonald-gray.ca

The inclusion of Accessory Dwelling Units (Carriage Home, Coach House) was a concern for 1/3 of the neighbours who commented, who were primarily focused on potential traffic increases and infrastructure demand.

The proposed density of the neighbourhood was a concern to 1/4 of the neighbours who commented, who were primarily focused on potential traffic increases and infrastructure demand.

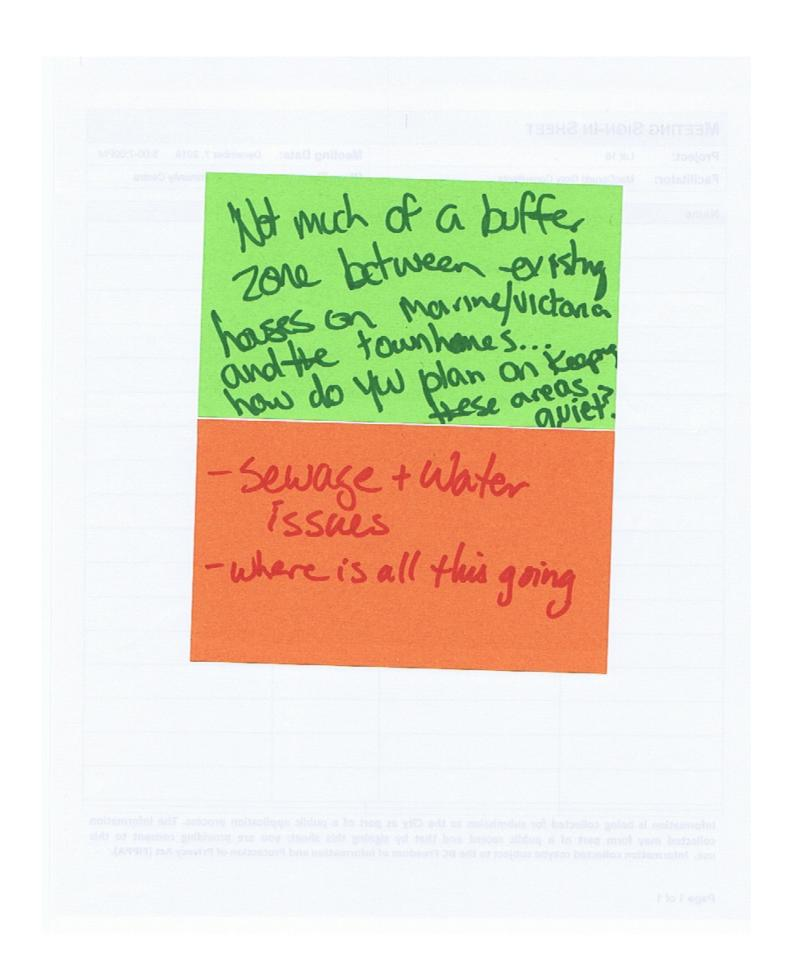
Encl: Scan – Meeting Sign In & Comment Sheets

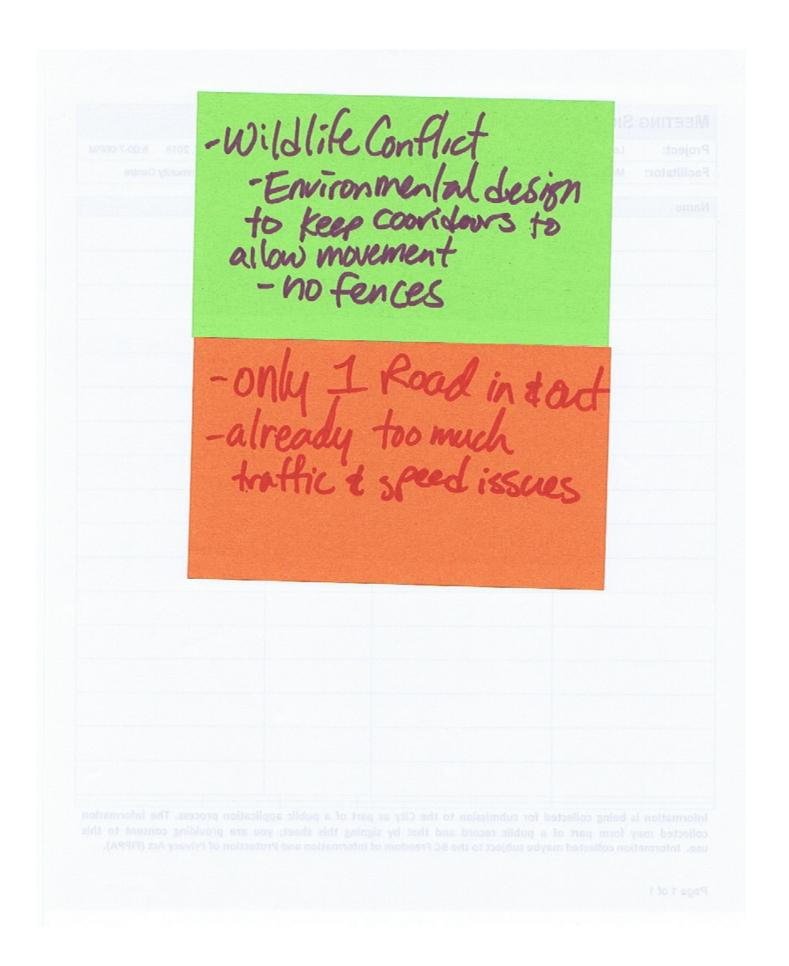
Cc: File: 15-0109



MEETING SIGN-IN SHEET **Meeting Date:** 5:00-7:00PM December 7, 2018 Project: Lot 16 Place/Room: **Ucluelet Community Centre** Facilitator: MacDonald Gray Consultants E-Mail Phone Name Address Alec Patherson 423 Marine Deve, Voz SAS 1328 VICTOROA RD MIKE GRAWBOIS GOED DUNGMORE 1343 VICTORY RD 411 MARINE DR 7443 WILLOWBRER 482 MARINE DR ine Overvelle 536 marine Pr Information is being collected for submission to the City as part of a public application process. The information collected may form part of a public record and that by signing this sheet; you are providing consent to this use. Information collected maybe subject to the BC Freedom of Information and Protection of Privacy Act (FIPPA). Page 1 of 1

MEETING SIGN-IN SHEET Project: Lot 16 Meeting Date: December 7, 2018 5:00-7:00PM Facilitator: MacDonald Gray Consultants Place/Room: Ucluelet Community Centre Name Address Phone E-Mail 1462 Victoria Rd 1497 VICTION RUM Information is being collected for submission to the City as part of a public application process. The information collected may form part of a public record and that by signing this sheet; you are providing consent to this use. Information collected maybe subject to the BC Freedom of Information and Protection of Privacy Act (FIPPA). Page 1 of 1





MEETING COMMENT SHEET Project: Lot 16 Meeting Date: December 7, 2018 5:00-7:00PM Facilitator: MacDonald Gray Consultants Place/Room: Ucluelet Community Centre Name Address Phone E-Mail 405 MARINE DR STEVEN LANG. Are you a resident of the District of Ucluelet? (please check the box that applies) No Information is being collected for submission to the District of Ucluelet as part of a public application process. The information collected may form part of a public record and that by signing this sheet; you are providing consent to this use. Information collected maybe subject to the BC Freedom of Information and Protection of Privacy Act (FIPPA). Comments: buffer needs to be 50' or greater Page 1 of 1

MEETING COMMENT SHEET Project: Lot 16 Meeting Date: December 7, 2018 5:00-7:00PM Facilitator: MacDonald Gray Consultants Place/Room: **Ucluelet Community Centre** Name Address Phone E-Mail Are you a resident of the District of Ucluelet? (please check the box that applies) Yes No Information is being collected for submission to the District of Ucluelet as part of a public application process. The information collected may form part of a public record and that by signing this sheet; you are providing consent to this use. Information collected maybe subject to the BC Freedom of Information and Protection of Privacy Act (FIPPA). Only concern is maintaining the 15m greenspace behind my house as a boffer to the new development. - not interested in a public trail. Should be treed. with no public access. - as per my produce aggrerant when I produced the wise. Page 1 of 1

Project: Lot 16 Meeting Date: December 7, 2018 5:00-7:00PM

Facilitator: MacDonald Gray Consultants Place/Room: Ucluelet Community Centre

Name		Address	Phone	E-Mail	
Hotes	TERLINE	M 208 534/7	ARIYK		
Are you a res	sident of the D	strict of Ucluelet? (please ch	neck the box that applies)	Yes	No

Information is being collected for submission to the District of Ucluelet as part of a public application process. The information collected may form part of a public record and that by signing this sheet; you are providing consent to this use. Information collected maybe subject to the BC Freedom of Information and Protection of Privacy Act (FIPPA).

Comments:

LOOKS LIKE SEITSIBLE PLAM

Project: Lot 16 Meeting Date: December 7, 2018 5:00-7:00PM

Facilitator: MacDonald Gray Consultants Place/Room: Ucluelet Community Centre

Name	Address	Phone	E-Mail	
@ Dunsmozi	1343 VICTORIA RO			
Are you a resident of the Di	strict of Ucluelet? (please check the b	ox that applies)	Yes	No

Information is being collected for submission to the District of Ucluelet as part of a public application process. The information collected may form part of a public record and that by signing this sheet; you are providing consent to this use. Information collected maybe subject to the BC Freedom of Information and Protection of Privacy Act (FIPPA).

Comments:

MEDICAL STRUICES?

SCHOOLS?

BUFFER?

MEETING COMMENT SHEET		
Project: Lot 16	Meeting Date:	December 7, 2018 5:00-7:00PM
Facilitator: MacDonald Gray Consultants	Place/Room:	Ucluelet Community Centre
Mame Address /	Phone	E-Mail
Maycollee 1302 Victoria		
Are you a resident of the District of Ucluelet? (please check the	ne box that applies)	Yes / No
Victoria Red. Connud How breen Space Protecting to More access to the	the existing p	ffer repedis
I don't like what	7 See	

Project: Lot 16 Meeting Date: December 7, 2018 5:00-7:00PM

Facilitator: MacDonald Gray Consultants Place/Room: Ucluelet Community Centre

Name Address Phone E-Mail

Butty Wingamy 345 /ew 34.

Are you a resident of the District of Ucluelet? (please check the box that applies) (Yes) No

Information is being collected for submission to the District of Ucluelet as part of a public application process. The information collected may form part of a public record and that by signing this sheet; you are providing consent to this use. Information collected maybe subject to the BC Freedom of Information and Protection of Privacy Act (FIPPA).

Comments:

- Overall, good start.
- I think more entry sites ug'd, especially for apartment-come in off matters on. also marine Dr. access is already there use it.
- not a fan of the carriage home inea ADU. Too much density.
- Patro Home area. interested in more into on these , poster :
- Going to create too much traffic on victoria Rd with only one access.
- Park is a good ided we nort need more trails. Keep greenspace where possible buil don't need trails.

MEETING COMMENT SHEET Project: **Meeting Date:** December 7, 2018 5:00-7:00PM Facilitator: MacDonald Gray Consultants Place/Room: Ucluelet Community Centre

Name		Address	Phone	E-Mail	
ARVID	JOHNSON	1477 VICTORIA RA			
Are you a	a resident of the D	District of Ucluelet? (please check t	he box that applies)	Yes L	No

Information is being collected for submission to the District of Ucluelet as part of a public application process. The information collected may form part of a public record and that by signing this sheet; you are providing consent to this use. Information collected maybe subject to the BC Freedom of Information and Protection of Privacy Act (FIPPA).

Comments:

My main concern is that our soft true Belt is left in Tact,
And that the perposed trails Do Not go.

through the green Belt !

MEETING COMMENT SHEET Project: Lot 16 Meeting Date: December 7, 2018 5:00-7:00PM Facilitator: MacDonald Gray Consultants Place/Room: Ucluelet Community Centre

Name	Address	Phone	E-Mail	
Ray Godfrey	1462 victoria RC			
Are you a resident of the D	istrict of Ucluelet? (please check the	box that applies)	Yes	No

Information is being collected for submission to the District of Ucluelet as part of a public application process. The information collected may form part of a public record and that by signing this sheet; you are providing consent to this use. Information collected maybe subject to the BC Freedom of Information and Protection of Privacy Act (FIPPA).

Comments:

Where is the designated greenspace buffer behind already existing Victoria Rd houses?

(an the infrastructure sustain this development (sewer, water)?

What about sidewalks, etc - especially on Victoria Rd 7 It is not nearly wide snough to accommodate all the traffic

Marine Drine is way more suitable for access for all this extra traffic Lwider, already has sidewalks)

the you building schools, grocery stones etc

We are not a high density community. Those many beds on such ting lots is ridiculous

Project: Lot 16 Meeting Date: December 7, 2018 5:00-7:00PM

Facilitator: MacDonald Gray Consultants Place/Room: Ucluelet Community Centre

Name Address Phone E-Mail

Partelon, Alec 423 Marine Dane

Are you a resident of the District of Ucluelet? (please check the box that applies)

No

Information is being collected for submission to the District of Ucluelet as part of a public application process. The information collected may form part of a public record and that by signing this sheet; you are providing consent to this use. Information collected maybe subject to the BC Freedom of Information and Protection of Privacy Act (FIPPA).

Comments:

- i) Who are the targetted audience for this doulepment? (in first time home bujers, Snew Birds, families ... oko).
- 2) What is "attainable" housing?
- 3) How will current infrastructure accommodate such development?
- 4) Why are /were presented Maps / drawings / decaments so innaccurate?
 - · Actual lot sizes.
 - a appartunity / Constraints Report.

I understand that this is of 11st attempt / draft, but I would expect more accurate information given the State of the proposed development.

- 5) How does having som so many units / parcels of land benefit the terminately local year hound community? / excluding financial benefit through laws.
 - Page 1 of 1

 Page 1 of 1

 Correctly Scruicins the community, how con this proposal justily

 excluding the community.

MEETING COMMENT SHEET Project: Lot 16 Meeting Date: December 7, 2018 5:00-7:00PM Facilitator: MacDonald Gray Consultants Place/Room: Ucluelet Community Centre

Name	Address	Phone	E-Mail	
MARTIN GREEN	411 MARINE DR.			
Are you a resident of the Dis	trict of Ucluelet? (please check the b	ox that applies)	Yes	No

Information is being collected for submission to the District of Ucluelet as part of a public application process. The information collected may form part of a public record and that by signing this sheet; you are providing consent to this use. Information collected maybe subject to the BC Freedom of Information and Protection of Privacy Act (FIPPA).

Comments:

- WE FEEL ACCESS OFF OF VICTORIA RD. WOULD CREATE

TOO MUCH TRAFFIC AS VICTORIA IS ALREADY A BUSY

THRU FARE FROM MATTERSON TO MARINE.

THE PROPOSED SMALL LOTS CONTAINING SECONDARY

- THE PROPOSED SMALL LOTS CONTAINING SECONDARY

SUITES & ADU'S CREATES A POTENTIAL OF & VEHICLES PER

LOT! TOO MANY! ALSO QUESTION TOURIST ACCOMODATION

ASPECT OF THE PROSECT.

- BOTTOM LINE:

WE NSED MORE AFFORDABLE HOUSING WITHOUT

THE HIGH DENSITY!!

MEETING COMMENT SHEET 5:00-7:00PM Meeting Date: December 7, 2018 Project: Lot 16 Place/Room: **Ucluelet Community Centre** Facilitator: MacDonald Gray Consultants E-Mail Phone Address Name Christine Overvelde 536 marine De

Yes No Are you a resident of the District of Ucluelet? (please check the box that applies)

Information is being collected for submission to the District of Ucluelet as part of a public application process. The information collected may form part of a public record and that by signing this sheet; you are providing consent to this use. Information collected maybe subject to the BC Freedom of Information and Protection of Privacy Act (FIPPA).

Comments:

Love the concent of more housing for locals but the location is not ideal for high-density Also want a neighbourhood - just for locals making it affordable for families & Starter individuals - (including rent-controlled units) Concerned about house-flipping, more Forrists. traffic, & vacation rentals - making it too transient & not building a Stable community whis can grow. Please Genelop a Aresivential area in the Surrounding green belt ourside of the Form - where Children can play Safely & we can all live in the natural landscape we all Page 1 of 1

Project: Lot 16 Meeting Date: December 7, 2018 5:00-7:00PM

Facilitator: MacDonald Gray Consultants Place/Room: Ucluelet Community Centre

Name	Address	Phone	E-Mail	
M Marrison	1497 Victoria Rd			
Are you a resident of the D	istrict of Ucluelet? (please check the	box that applies)	Yes	No

Information is being collected for submission to the District of Ucluelet as part of a public application process. The information collected may form part of a public record and that by signing this sheet; you are providing consent to this use. Information collected maybe subject to the BC Freedom of Information and Protection of Privacy Act (FIPPA).

Comments:

Concern for proposed developments traffic potterns matting cousing unsafe empents of traffic on nurrow residential rand (Victoria Location of appartment building not ideal - interruption of views done to Big Boards area, community control. Put parts at matterson/ Marine and pot appartment building in middle at 1st 16.

Concern for facation of course to internal loop road - hoster it at Marine or which is wider

Can current water supply serve that empent of development?

Had long to build out?

Emergency survives access?

What plans for the planting, landscaping? Ensuring native plants, plant trees with consideration for their growth

MEETING COMMENT SHEET 5:00-7:00PM Meeting Date: December 7, 2018 Project: MacDonald Gray Consultants Place/Room: **Ucluelet Community Centre** Facilitator: E-Mail Phone Address Name 1491 VICTORIA RA MYLLS MORRISON Are you a resident of the District of Ucluelet? (please check the box that applies) Yes No Information is being collected for submission to the District of Ucluelet as part of a public application process. The information collected may form part of a public record and that by signing this sheet; you are providing consent to this use. Information collected maybe subject to the BC Freedom of Information and Protection of Privacy Act (FIPPA). ACI PRECIOUS DEVELOPMENT PLANS HAD: - MORE A CLES FROM BOTH SYDES! - RACHET RACE PARKER. - MORE A CLES FROM BOTH SYDES! - RACHET RACHET RACHET. - TRALL TO BIG REG. - (SPOIRS EXPERIENCE OX BIG OLXH) - SKME & BANK IS Close 700 - VICTUAL ROADIS TOU SMAA TO HABBLE - FIRE ENERGENCY TSUNALI ECRUS PARGERE THAMF Au In Page 1 of 1

Project:

Meeting Date:

December 7, 2018

5:00-7:00PM

Facilitator:

MacDonald Gray Consultants

Place/Room:

Ucluelet Community Centre

Name	Address	Phone	F-Mail		
MARC FULLER	482 MARINE DR				
Are you a resident of the	District of Ucluelet? (please check the	box that applies)	Yes	No	

Information is being collected for submission to the District of Ucluelet as part of a public application process. The information collected may form part of a public record and that by signing this sheet; you are providing consent to this use. Information collected maybe subject to the BC Freedom of Information and Protection of Privacy Act (FIPPA).

We currently live on Victoria Rd and are building on Lot 13 Marrie DR (482 MARINE). We also own LOT D and a unit at the Ridge, as needless to say we are heavily invested Obviously the removal of the 10m salback we were told was in place around LOT 16 is our biggest concern. Secondly, density is another oncern. Another covern is disruption in the neighbourhood due to organing construction and it's noise and traffic congestion.

From: Nicole Morin
To: Nicole Morin

Subject: FW: Lot 16 development

Date: March 29, 2021 10:06:38 AM

From: Destiny P

Sent: March 27, 2021 2:36 PM **To:** Info Ucluelet <<u>info@ucluelet.ca</u>> **Subject:** Lot 16 development

Hi there,

I am a resident of Victoria Road and attended the council meeting on March 23rd, 2021 where the proposed development of Lot 16 was discussed.

I have many concerns with the proposal and was confused by the outcome of the meeting. Can you please clarify what the next step is for this development and whether you will be soliciting additional public input? I am very disappointed that public comments were not included in the appendix and felt that the summary provided only touched on a few concerns of the residents of Victoria Road. This is a massive development, which will have long lasting implications to the future vision of our neighborhood and the community plan of Ucluelet and I feel that there has been insufficient public engagement thus far.

Thank you for listening to my concerns. I look forward to hearing from you on what the next steps are and how I can make my voice heard.

Sincerely, Destiny Poruchny 1449 Victoria Road

[External]
To The Mayor, Council and District of Ucluelet

We are writing this in response to the development of Lot 16 as owners of property adjacent to said development (Lot D Marine Drive) We are not in opposition of this new development but rather welcome it as it will add a much need mix of housing for our growing town We do however have the following concerns:

The CD-2 Zone - BIG BEACH (see attached) states that there must be a "10 metre vegetation buffer abutting all existing residential lots in abutting Zones in order to provide a buffer between existing homes and the development in this zone"

This was discussed at length in the Public Information Meeting with the development company (MacDonald Gray) at their Public Open House meeting December 7, 2018 In fact this was the number one concern by neighbouring residents along both Marine Drive and Victoria Road
The documentation supplied by MacDonald Gray at this meeting also makes mention of retaining rear yard privacy for existing homes that are adjacent to the development (see

attached)

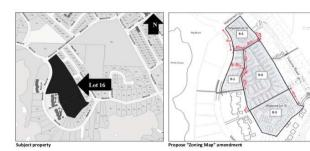
Residential Townhomes Single Storey (or walk in level walk out basement where grades permit) patio style townhomes are shown along the bluff. These are 1,400sq.ft. ground floor master floor plates. The units are shown set back from the bluff to retain rear yard privacy for existing homes below macdonald gray

This resident feedback over the green space buffer along BOTH Victoria Road and Marine Drive was brought to the District's attention in the zoom meeting on March 23, 2021 as it was not attached to any of the documents given to the District See March 23, 2021 Regular Council Meeting YouTube Video https://www.youtube.com/watch?v=BEO79B9QJWg Time 51 00 where Councillor McEwan asks to see the Public Input Document from December 7, 2018 that was not included in the application

We want to make sure that this green space buffer along BOTH Victoria Road and Marine Drive is put into the language of the document to ensure that it will in fact be adhered to along ALL adjacent lots on Victoria and Marine Drive and not tallied up and added to a single parkland "wherever the topography allows" as Mr Gray says at Time 52:37

Throughout the zoom meeting of March 23, 2021 the mention of a 10m green buffer is exclusively talked about along Victoria Road with no mention of Marine Drive, even though it was voiced by BOTH Victoria Road and Marine Drive residents at the Public Open House meeting December 7, 2018

The lot map supplied in the Notice of Public Hearing document shows both a 10m buffer and a 75m setback for lots adjacent to Victoria Road, but only a 10m setback for lots along Marine Drive, and must be corrected



The wording of the Public Hearing Notice for Lot 16, makes no mention of a green space buffer either Rather the wording is as such:

This wording allows the development to clear to their lot line as long as the "principal building" is built at a minimum of 10m from the external lot line, therefore eliminating any green buffer whatsoever Furthermore it could allow for an accessory building to be built within this 10m setback if that is not explicitly addressed in the language for the new zoning of Lot 16

As I am sure I speak for every adjacent neighbour of Lot 16, please ensure this 10m green buffer is maintained and enforced along BOTH Victoria Road and Marine Drive Adding the green buffer should be exclusive of the development's setbacks and not be the developments setback. An increase in setback from 75m to 10m without any mention of green space is unacceptable. This is by far the highest density development in Ucluelet and as such demands an adequate buffer if such density is to be approved

2. INFRASTRUCTURE

Another important matter for discussion that does not just pertain to Lot 16 but to all future development, is the timely infrastructure upgrades that will be required for the increase load these developments will have on our current Sewer, Water, Roads, Sidewalk etc. Have these been addressed and planned for? We all know of our water issues but not many, myself included, are aware of any confirmed action plan and funding allocation to address its supply and clarity issues

Some "clarity" and by-whens would be greatly appreciated from Council and The District

3. CARRIAGE HOUSE / PARKING
Great that the new R6 zoning in the inner-circle of lots only allows one bed & breakfast room and I too along with Mayer Noel applaud Mr Gray for using the following language:
"owner occupied with secondary suite or bed & breakfast designation" However, it seems that allowing detached suites or carriage houses to such small lots seem counterintuitive
Would this not be better suited to larger lots that would allow increased privacy both on each lot in question and adjacent lots? Also, this brings up the question of how do these small
lots accommodate the off-street parking requirements stated in the Division 500 of the Zoning Bylaw?

Let's say for argument a lot designated R6 is a 2 bedroom primary with a 1 bedroom carriage house - that could equate to 6 people that each have a vehicle With such small lot
frontage in this area street parking will be at a premium and depending on the road width and sidewalk infrastructure built could provide for congestion and egress issues in the future

Thanks for your time and consideration of these issues We look forward to the development of Lot 16 and are excited for the new dynamic this will bring to our housing market Sincerely Andrea and Marc 482 Marine Drive Lot D Marine Drive

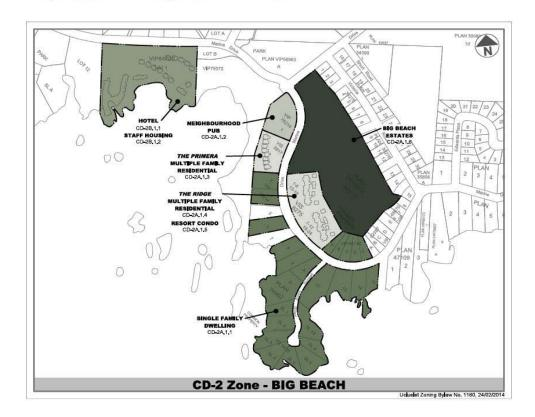
CD-2 Zone - BIG BEACH

In this Comprehensive Development Zone, the density bonusing framework is based on a 15 20% parkland dedication/ amenity contribution, which is to be in the form of

- 1. public recreational amenities, open space and green space;
- 2. new swimming pool and fitness facility, which will be privately owned and maintained;
- 3. 10 metre vegetation buffer abutting all existing residential lots in abutting Zones in order to provide a buffer between existing homes and the development in this zone.

2014 Update: The latter two amenities remain to be provided with the future development of Remainder Lot 16, labeled "Big Beach Estates" in plan and as further defined below, in the CD 2A SubZone. The amenities for the CD 2B SubZone have been accounted for, and the Black Rock Resort has largely developed this subarea. Descriptions for the SubZones follow.

Comprehensive Development ("CD-2 Zone") Plan

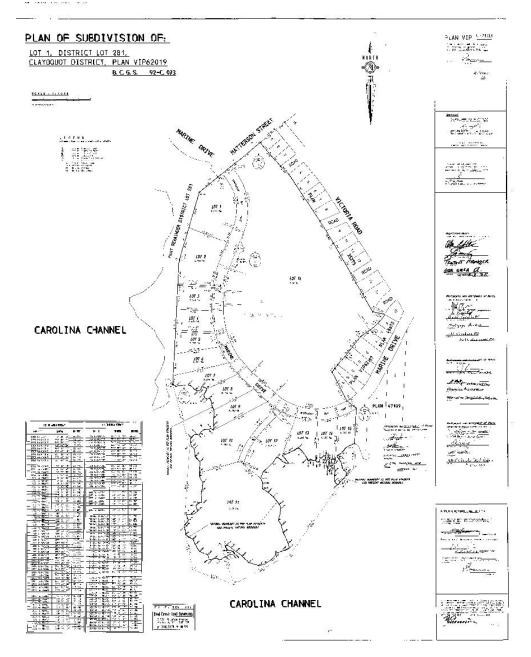


CD-2A SubZone - DISTRICT LOT 281 (Lot 1)

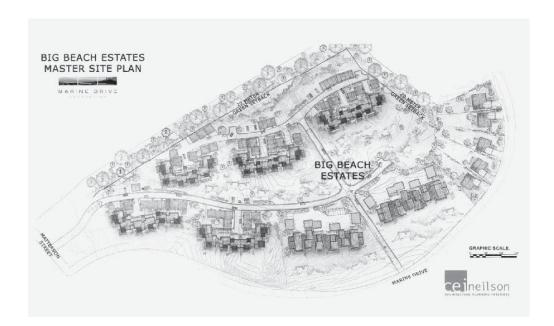
2014 Update: Plan VIP76214 created 16 lots, and most of the development parcels as follows:

- Lot 1 is designated for neighbourhood pub use.
- Lot 2 was developed as multiple family residential only per Strata Plan VIS5917 (The Primera). In 2008, an owner was successful in its Court case against the original developer regarding representations suggesting tourist accommodation use was permitted but a related challenge of the Zoning Bylaw was unsuccessful. The Court upheld the District's zoning as multiple family residential use only, with no nightly rentals or other commercial tourist accommodation permitted on these lands or under the multiple family residential use category.
- Lots 5 and 7 were removed from the CD 2A Zone and placed in the Vacation Rental (VR 1) Zone, further to rezoning applications.
- Lot 11 was originally intended for a wellness centre but was subsequently rezoned and subdivided into single family dwelling lots.
- Lot 16 was the large lot created north of Marine Drive, labeled "Big Beach Estates". It remains only partially subdivided and developed:
 - Lot A, Plan VIP80735 created a lot for two buildings, The Ridge, which was stratified into 24 units per Strata Plan VIS6275.
 - Plan VIP86140 created 5 single family dwelling lots.
 - o PID 025 812 823 Lot 16, Plan VIP76214 except that part in Plan VIP80735, VIP83067 and VIP86140 ("Remainder Lot 16") will support additional subdivision and development according to this zone, noting the Big Beach Estates Master Plan may require further consideration following requested alteration of uses and densities in rezonings subsequent to the preparation of that plan. Amenities are outstanding in this area, and are preferred to be accessed off Matterson Drive to create synergy with the Community Centre.
 - The maximum density for Multiple Family Residential use has been reached, through the 18 dwelling units in The Primera and 12 dwelling units in The Ridge.
 - With 12 Resort Condo units developed at The Ridge, up to 76 Resort Condo units may be provided on Remainder Lot 16, in addition to other uses noted below.

Subdivision Plan VIP76214:



Ucluelet Zoning Bylaw No. 1160, 2013



Big Beach Estates Master Plan (per Zoning Amendment Bylaw 1045, 2006):

CD-2A.1 Permitted Uses:

- CD 2A.1.1 The following uses are permitted on Lots 3, 4, 6, 8 15 Plan VIP76214 (and lots subdivided therefrom) and on Lots A E, Plan VIP86140, in the areas of the CD 2 Zone Plan labeled "Single Family Dwelling", but secondary permitted uses are only permitted in conjunction with a principal permitted use:
 - (1) Principal:
 - (a) Single Family Dwelling
 - (2) Secondary:
 - (a) Bed and Breakfast
 - (b) Home Occupation
 - (c) Secondary Suite
- CD 2A.1.2 The following uses are permitted on Lot 1, Plan VIP76214, , in the area of the CD 2 Zone Plan labeled "Neighbourhood Pub", but *secondary*

permitted uses are only permitted in conjunction with a principal permitted use:

- (1) Principal:
 - (a) Neighbourhood Pub
- (2) Secondary:
 - (a) Mixed Commercial/Residential
- CD 2A.1.3 The following uses are permitted on Strata Plan VIS5917, in the area of the CD 2 Zone Plan labeled "The Primera Multiple Family Residential", but secondary permitted uses are only permitted in conjunction with a principal permitted use:
 - (1) Principal:
 - (a) Multiple Family Residential
 - (2) Secondary:
 - (a) Home Occupation
- CD 2A.1.4 The following uses are permitted on Strata Plan VIS6275, in the area of the CD 2 Zone Plan labeled "The Ridge Multiple Family Residential / Resort Condo", but secondary permitted uses are only permitted in conjunction with a principal permitted use:
 - (1) Principal:
 - (a) Multiple Family Residential
 - (2) Secondary:
 - (a) Home Occupation
- CD 2A.1.5 The following uses are permitted on Strata Plan VIS6275, in the area of the CD 2 Zone Plan labeled "The Ridge Multiple Family Residential / Resort Condo", with no secondary permitted uses:
 - (1) Principal:
 - (a) Resort Condo
 - (2) Secondary: N/A
- CD 2A.1.6 The following uses are permitted on *Remainder Lot 16* (and lots subdivided therefrom), , in the area of the CD 2 Zone Plan labeled "Big Beach Estates", not already developed per previous subsections, with no *secondary permitted uses*:
 - (1) Principal:

- (a) Resort Condo
- (b) Retail
- (c) Personal Services
- (d) Recreational Services
- (e) Community Use
- (2) Secondary: N/A

CD-2A.2 Lot Regulations

- CD 2A.2.1 Minimum Lot Size:
 - (1) Single Family Dwelling:
 - (a) 1,000 m² (¼ acre) for 5 lots in Plan VIP86140
 - (b) $2,000 \text{ m}^2$ (½ acre) otherwise
 - (2) Multiple Family Residential: 1,000 m² (¼ acre)
 - (3) Resort Condo: 1,000 m² (½ acre)
 - (4) Neighbourhoob Pub with Mixed Commercial/Residential: 6,475 m² (1.6 acre)
 - (5) Retail: 800 m² (8,600 ft²)
 - (6) Personal Services: 800 m² (8,600 ft²)
 - (7) Recreational Services 800 m² (8,600 ft²)
 - (8) All other uses: N/A
- CD 2A.2.2 Minimum Lot Frontage:
 - (1) Single Family Dwelling: 18 m (60 ft)
 - (2) Duplex Dwelling: 18 m (60 ft)
 - (3) Multiple Family Residential: 23 m (75 ft)
- CD 2A.2.3 Minimum Lot Width: N/A
- CD 2A.2.4 Minimum Lot Depth: N/A

CD-2A.3 Density:

- CD 2A.3.1 Maximum Number:
 - (1) Single Family Dwelling: 1 per lot
 - (2) Multiple Family Residential:
 - (a) 18 dwelling units on Strata Plan VIS5917 (The Primera)
 - (b) 12 dwelling units on Strata Plan VIS6275 (The Ridge)
 - (3) Resort Condo:
 - (a) 12 dwelling units on Strata Plan VIS6275 (The Ridge)

Ucluelet Zoning Bylaw No. 1160, 2013

(August, 2014)

- (b) 76 dwelling units on Remainder Lot 16
- (4) Neighbourhoob Pub with Mixed Commercial/Residential:
 - (a) Neighbourhoob Pub: 1,942 m² (20,900 ft²)
 - (b) Residential component of Mixed Commercial/Residential:

6 dwelling units with 487.5 m² (5,250 ft²) gross floor area combined, and each unit must not be less than 46.5 m² (500 ft²) gross floor area

(5) Retail, Personal Services & Commercial Recreation:

1,672 m² (18,000 ft²) combined total

- (6) All other uses: N/A
- CD 2A.3.2 Maximum Floor Area Ratio:
 - (1) Single Family Dwelling: 0.50
 - (2) Multiple Family Residential: 0.70
 - (3) Neighbourhoob Pub with Mixed Commercial/Residential: *N/A*
 - (4) All other uses 0.50
- CD 2A.3.3 Maximum Lot Coverage:
 - (1) Single Family Dwelling: 35%
 - (2) Multiple Family Residential: 40%
 - (3) Neighbourhoob Pub with Mixed Commercial/Residential: 50%
 - (4) All other uses: 30%

CD-2A.4 Maximum Size (Gross Floor Area):

- CD 2A.4.1 Principal Building: N/A
 - (1) Neighbourhoob Pub with Mixed Commercial/Residential:
 - (a) Neighbourhoob Pub: 1,942 m² (20,900 ft²)
 - (b) Residential component of Mixed Commercial/Residential:

6 dwelling units with 487.5 m² (5,250 ft²) gross floor area combined, limited to gross floor area above pub

- (2) All other uses: N/A
- CD 2A.4.2 Accessory Buildings:
 - (1) Single Family Dwelling: 60 m² (645 ft²) combined total per *lot*
 - (2) Multiple Family Residential: 60 m² (645 ft²) combined total per lot
 - (3) Neighbourhoob Pub with Mixed Commercial / Residential: N/A

(4) All other uses: 80 m² (860 ft²) combined total per *lot*

CD-2A.5 Maximum Height:

CD 2A.5.1 Principal Buildings & Structures:

(1) Single Family Dwelling: 9 m (30 ft) or 2 ½ storey

(2) Multiple Family Residential: 12 m (39 ft) or 3 storey

(3) Neighbourhoob Pub with Mixed Commercial/Residential: 11 m (36 ft)

(4) All other uses: 11 m (36 ft)

CD 2A.5.2 Accessory Buildings & Structures: 5.5 m (18 ft)

CD-2A.6 Minimum Setbacks:

CD 2A.6.1 The following minimum setbacks apply, as measured from the *front lot line*, *rear lot line* and *side lot lines*(s), respectively:

	(a) Front Yard	(b) Rear Yard	(c) Side Yard –	(d) Side Yard –
	Setback	Setback	Interior Setback	Exterior Setback
	l			
(1) Single Family	Dwelling – Lots	less than 2,023 m	² (½ acre) in lot area	a:
(i) Principal	7.5 m (25 ft)	6 m (20 ft)	1.5 m (5 ft)	5 m (16.5 ft)
(ii) Accessory	7.5 m (25 ft)	1.5 m (5 ft)	1.5 m (5 ft)	5 m (16.5 ft)
(2) Single Family	z Dwelling – Lots	at least 2 023 m² (½ acre) in lot area:	
(i) Principal	7.5 m (25 ft)	6 m (20 ft)	7.5 m (25 ft)	5 m (16.5 ft)
(ii) Accessory	7.5 m (25 ft)	1.5 m (5 ft)	7.5 m (25 ft) 1.5 m (5 ft)	5 m (16.5 ft)
(iii) In addition,	for principal build	ling, the side yards	s combined must n	ot be less than 20%
of the lot width.	1 1	8, 3		,
(3) Multiple Fam	nily Residential:			
(i) Principal	6 m (20 ft)	6 m (20 ft)	6 m (20 ft) 1.5 m (5 ft)	6 m (20 ft)
(ii) Accessory	7.5 m (25 ft)	1.5 m (5 ft)	1.5 m (5 ft)	5 m (16.5 ft)
(4) Naighbourha	ood Pub, Recreatio	anal Services or C	'ommunity I lee:	
(i) Principal	7.5 m (25 ft)	7.5 m (25 ft)	7.5 m (25 ft)	7.5 m (25 ft)
(ii) Accessory	7.5 m (25 ft) 7.5 m (25 ft)	1.5 m (5 ft)	1.5 m (5 ft)	5 m (16.5 ft)
	710 111 (20 11)	110 111 (0 11)	110 111 (0 11)	0 111 (1010 11)
(5) All other use				
(i) Principal	7.5 m (25 ft)	7.5 m (25 ft)	7.5 m (25 ft)	7.5 m (25 ft)
(ii) Accessory	8 m (26 ft)	1.5 m (5 ft)	7.5 m (25 ft)	7.5 m (25 ft)
(iii) In addition, family dwelling lo	7.5 m minimum ot or <i>multiple famil</i>	yard setback ap y residential lot or	oplies to all <i>lot line</i> lot with a principa	es abutting a single al residential use.



Lot 16 Public Open House

Friday, December 7th, 2018

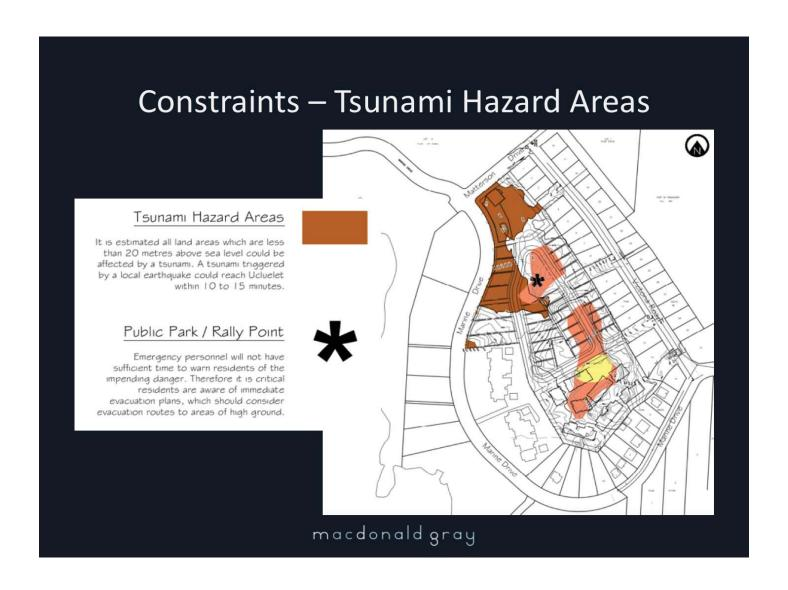


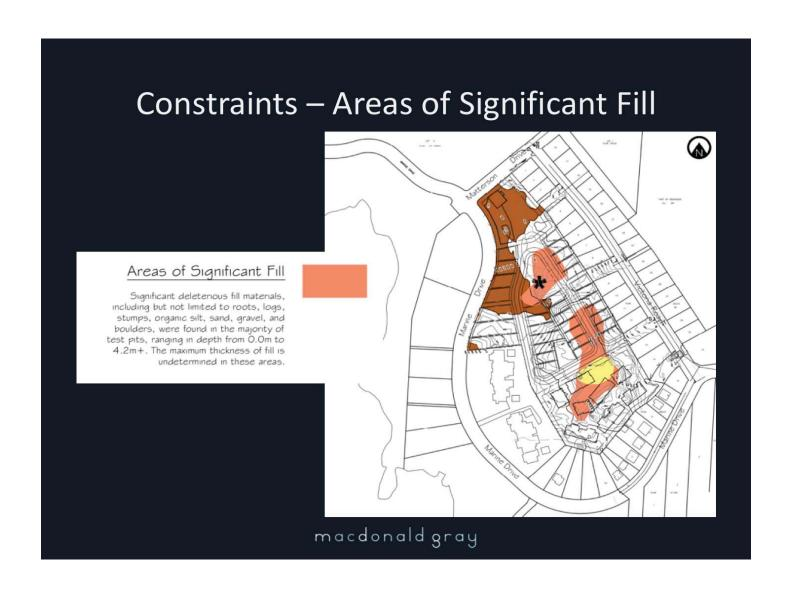
The Land Use Concept

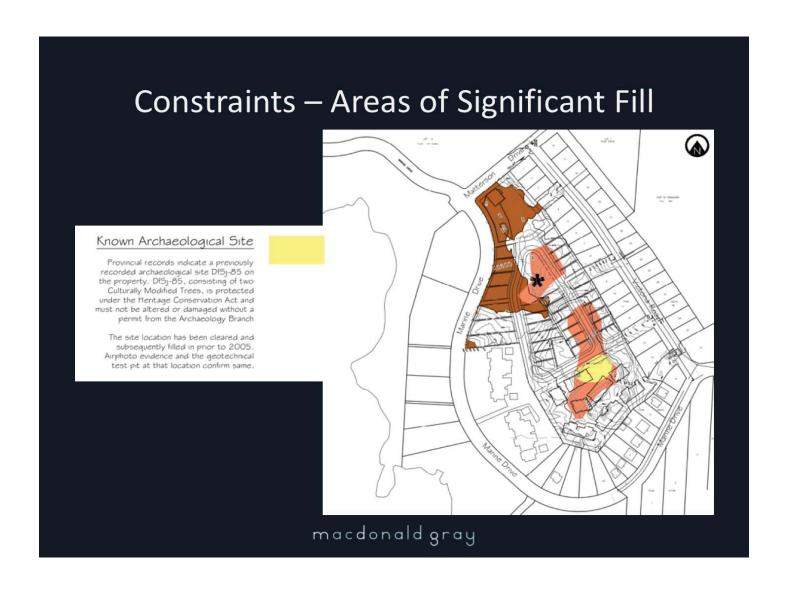
- The Land Use Concept shown today is a 'proof of concept' generated for our due diligence to ensure that we can physically accommodate the uses and layout proposed.
- This plan has everything we felt there is a need for in Ucluelet with some adaptive planning frameworks applied.
- Building footprints are shown diagrammatically for the land use discussion.

The Land Use Concept

- All sites would be subject to the Development Permit process, for which we could consider generating a new tailored Development Permit Area attached directly to the Zoning Bylaw
- This should be a good way to capture any land use related concerns expressed by the public - privacy, stepping the building masses back, buffering, etc.
- We expect that there will be thoughtful input from the public on their concerns related to the land use concept.









Residential Apartments (Rental)

- The intent is to provide an attainable housing option for local residents.
- The conceptual site plan is based on a 50unit Apartment Building (avg. unit: 825sq.ft.).



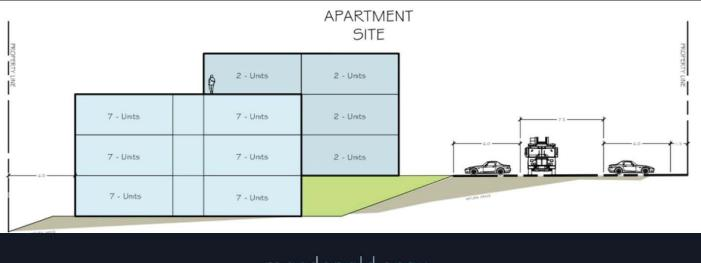
Residential Apartments (Rental)

- Access is From Matterson Drive.
- A fire access may be required through to the internal looped road.
- Surface parking is indicated due to the shallow bedrock at this location.



Residential Apartments (Rental)

 The building is illustrated as stepped to pick up the grade change, make the building less imposing along Marine Drive, and allow views from 4th storey units. This is just a concept to be refined later.



Residential Townhomes

- The intent is to provide housing choice for residents who do not want to maintain yard space.
- The conceptual site plan is based on a 30 unit strata.



Residential Townhomes

- Single Storey (or walk in level walk out basement where grades permit) patio style townhomes are shown along the bluff.
- These are 1,400sq.ft. ground floor master floor plates. The units are shown set back from the bluff to retain rear yard privacy for existing homes below



Residential Townhomes

 Two Storey (or parking under walk up - chalet style) townhomes are indicated behind or staggered from the single storey units to maximize view potential.



 Three storey (family units) are located along and accessed from the main roadway where there is restricted view potential.

Adaptive Small Lot Residential

- These are intended to be attainable small lot single family residential lots for local residents.
- The adaptive land use framework is intended to provide owners the option to develop suites or accessory dwellings as 'mortgage helpers' to offset recent increases in land costs.



Adaptive Small Lot Residential

- The intent is to allow for a primary home, accessory dwelling unit and internal suite in an adaptive tourist accommodation/residential scenario.
- Individual lot layout concepts are provided for discussion purposes to illustrate how the uses could be accommodated on a lot.



Adaptive Small Lot Residential

- The intent is to allow for a primary home, accessory dwelling unit and internal suite in an adaptive tourist accommodation/residential scenario.
- Building heights are as indicated to allow for views from upper floors (3storey).



Large View Lots (Marine Drive)

 These are intended to be standard single family 'market' residential lots.




Large View Lots (Marine Drive)

- Rear access to the lots is proposed to avoid having vehicles backing out onto Marine Drive.
- Garage doors would be set to the rear which will improve the look of the streetscape along Marine Drive.



Neighbourhood Park (Public)

 The park is intended as an open space for the entire neighbourhood that will offset the proposed density on individual lots.



Neighbourhood Park (Public)

- The park site has been located to align with proposed trail connections.
- The park will also act as the neighbourhood rally point during a Tsunami event.



Thank You!

Please be sure to sign in and fill out a comment sheet

From: Paula de Jong

To: <u>Community Input Mailbox</u>; <u>dominic gauthier</u>

 Subject:
 re: Amendment bylaw 1284, 2021

 Date:
 May 31, 2021 8:24:33 PM

[External]

Hello,

We are property owners of 405 Marine Drive - Paula de Jong & Dominic Gauthier.

We want to submit our opposition to the proposed zoning changes to "lot 16". When we bought our home, we did extensive research on the plan for this lot, which is located directly behind our property. We recognize the need for affordable housing and support the original development which included less density, access off of Marine and Matterson as well as the 20m green space buffer.

We are concerned about the following impacts of the proposed changes:

- We are deeply concerned about the ecological damage caused by the decreased greenspace setbacks. Originally these were proposed to be 20m and should remain as a green belt to protect the wildlife, noise, privacy and sensitive ecological zones. We would like to see this area protected as an ecological corridor with no trails or roads.
- Road access off of Victoria drive this is a quiet family-filled street that cannot handle
 the increased volume of traffic that would be demanded by 28 townhomes, 48 homes (
 with rental suites) The original proposal was for road access of off Materson and marine
 drive, in which we support.
- Opposed to the level of density. The new zoning is a massive increase from the original proposal, which raised concerns about noise, light pollution, traffic, and damage to the environment.
- Excluding the min on site outdoor recreation space feels like you're trying to maxmize the number of units without maintaining the greenspace and ecology that draws us all to the area.

While we support the development of affordable homes that are desperately needed for locals, we are concerned about the density, traffic, infrastructure, and impact on the environment that this zoning amendment is proposing.

Paula

From: <u>Deborah</u>

To: Community Input Mailbox

Subject: District of Ucluelet Proposed Zoning Amendment Bylaw no. 1284, 2021

Date: May 31, 2021 8:00:59 PM

[External]

To Whom it May Concern:

We are the owners and reside at Lot 6, District Lot 281, civic address 419 Marine Drive, and we believe this bylaw will affect our interests.

The 10m designated green space buffer zone provided for in the original bylaw 1160, 2013, has been removed in this proposal and as current property owners and residents we strongly object to this glaring omission.

The proposal seems to disregard this original and very important green space designation; the only space between existing homes and residences in this development proposal is now only referring to small setbacks from adjacent lot lines. This will result in noise, congestion and an overall detrimental change to Ucluelet's small village landscape, not to mention the strain on current infrastructure. Do tourists want to leave their cities to visit another city?

This proposal is more representative of dense housing found in a larger city and appears to primarily represent the developers interest by packing in as many units as possible. This is not why we or many of our neighbors choose to live here.

Thanks for the opportunity to make our submission. Regards, Deborah and Scott Murray 419 Marine Drive, Ucluelet, B.C. VOR 3A0

Sent from Mail for Windows 10

From: mikebev ayre

To: Community Input Mailbox

Subject: Hearing Bylaw #1284, 2021 (Lot 16, Marine Dr)

Date: June 1, 2021 8:39:03 PM

[External]

As members of the Ucluelet community, we are encouraged to see further development of housing to cater to many family sizes.

Our one concern is with regards to the outdated pump station located on the corner of Marine and Victoria. This pump station is antiquated and currently breaks down at least twice a year, resulting in contaminated water being pumped into the creek that crosses our property (394 Marine Drive) as well as our 2 neighbours properties, and is then deposited into Little Beach Bay. If it is the intention that this pump station also be used for this new development, we would have a serious concern. The current pump station needs an upgrade in the very near future with the number of properties that it already services.

Michael and Beverley Ayre 394 Marine Drive

From: <u>Sylvia Pluegge</u>

To: Community Input Mailbox

Subject: District of Ucluelet Zoning Bylaw No.1284, 2021

Date: June 1, 2021 12:20:24 PM

[External]

To Public Hearing June 8, 2021.

Hello,

Norbert and Sylvia Pluegge, we are the owners of 423 Marine Drive, Ucluelet BC.

Our property backs onto Lot 16 and the development that will be the Townhouses on Proposed Lot B, R-3.

Under your #3 subheading #(5) it says on proposed Lot B" the minimum "setbacks" for principal buildings from "external lot lines shall be 10m.

We think the setback of 10m is not wide enough and is too close to our property line. Can you please consider a much wider Setback and leave the trees and the shrubs in the 10m setback?

I would like to know how high and wide the buffer zone is, that is directly behind our property. I called the planning department last week and they could not answer that question. I was told that the property line is in the middle of that rise (buffer).

How many stories high, how tall, will the townhouses be?

Please consider a much wider setback from property line and the green space to ensure more privacy and quietness for the enjoyment of living there. The wildlife travels through there as well.

We love the quiet, peaceful and the serene green space environment behind us.

Thank you for taking the time to read this,

Sincerely,

Norbert and Sylvia Pluegge.





June 2, 2021

District of Ucluelet PO Box 999 Ucluelet, BC VOR 3A0

Attention: Mayor Noel and Councilors Cole, Hoar, Kemp and McEwen

RE: Marine Drive Lot 16 Public Hearing

District of Ucluelet Zoning Amendment Bylaw No. 1284, 2021

The Ridge VIS 6275

515 & 545 Marine Drive, Ucluelet

We write on behalf of the Council of Owners, Strata Plan VIS4490

The Strata Council of The Ridge wishes to provide their feedback on the proposed development plan for Lot 16 on Marine Drive.

The Council is supportive of the overall plan that would provide much needed family friendly and long-term rental housing. The dedication of greenspace buffers between the development and existing properties, such as The Ridge, are positive aspects of the plan. The inclusion of dedicated pedestrian paths to connect foot traffic from Lot 16 through the greenspaces to Marine Drive is a positive as well.

The Council would like to see the inclusion of a fence between The Ridge and the proposed development on the back (or east) side of The Ridge. This physical barrier would encourage foot traffic to use the dedicated pedestrian paths and reduce the incidents of "cutting" through.

We appreciate your consideration and look forward to further discussion.

Yours truly,

ARDENT Properties Inc.

Christine Brice Strata Manager

CB